

CHARTER TOWNSHIP OF HIGHLAND

1600 W. Highland Rd – Training Room - Highland, Michigan 48357 248/887-3791

REGULAR BOARD OF TRUSTEES MEETING AGENDA April 4, 2022 - 6:30 P.M.

- 1. Call Meeting to Order
- 2. Pledge of Allegiance
- 3. Roll
- 4. Approval of Agenda
- 5. Consent Agenda Approval
 - Approve:
 - a) March 21, 2022 Special Board of Trustees Minutes
 - b) List of Bills dated April 7, 2022 plus additions
 - c) Oakland County West Nile Virus Reimbursement Program Grant
 - d) Appoint Jennifer Frederick as Activity Center Advisory Council Member

Receive and File:

Building Department – February 2022 Financial Report – February 2022 Fire Department Report – February 2022 Library Board Minutes – February 2022 Library Director's Report – March 2022 Sheriff's Department Report - February Treasurer's Report – February 2022

- 6. Announcements and Information Inquiry:
 - a) Highland Township Offices will be closed on Good Friday, April 15, 2022
 - b) Highland Community Prayer Breakfast, May 5, 2022, Thrive Church, doors open at 8:00 a.m.
 - c) Founders Day Parade and Festivities on Saturday, May 21, 2022, at 10:00 a.m.
- 7. Public Comment
- 8. Pending Business:
 - a) Proposed Board Ordinance No. 471, Gas Franchise Ordinance granting to Grantee Energy Company, its successors and assigns, the right and authority to lay, maintain and commercially operate gas lines and facilities including but not limited to mains, pipes, services and on, under, along, and across public places including but not limited to highways, streets, alleys, bridges, and waterways, and to conduct a local gas business in the Charter Township of Highland, Oakland County, Michigan for a period of thirty years.
 - b) Proposed Zoning Amendment Z-027 to rezone Parcel 11-8-400-004 (vacant Middle Road 122.5 acres) from ARR, Agricultural and Rural Residential Zoning District to R-3, Single Family Residential Zoning District. The designation for the property is Small to Medium Single Family Residential (Open Space). Owner: Mantua Properties.

- 9. New Business:
 - a) Resolution # 22-06 Oakland County West Nile Virus Reimbursement Program
 - b) Resolution #22-07 to Authorize Road Closure for Founders Day Parade and Events
 - c) Resolution #22-08 to Authorize the Placement of Signage on M-59 Median for Founders Day Celebration
 - d) Freedom Work Opportunities 2022 Lawn Maintenance Agreement
 - e) Approval of Purchase Agreement for Property at 146 John St., Highland
 - f) Budget Amendment for Purchase of Property
 - g) Fire Millage Renewal
- 10. Adjourn

This zoom connection will be available to the public: <u>https://us02web.zoom.us/j/87213320106</u>. Meeting ID: 872 1332 0106

Any member of the audience wishing to address the board will be asked to state his/her name and address. Anyone planning to attend the meeting who has need of special assistance under the Americans with Disabilities Act (ADA) is asked to contact the Clerk's office at (248) 887-3791 prior to the meeting. Our staff will be pleased to make the necessary arrangements.

1. Call Meeting to Order

Time: _____

Number of Visitors: _____

2. Pledge of Allegiance

Township Board Meeting Roll Date: April 4, 2022

Present	Absent	Board Member
		Rick A. Hamill
		Tami Flowers
		Jenny Frederick
		Judy Cooper
		Brian Howe
		Beth Lewis
		Joseph Salvia

Start Time: _____End Time: _____

4. Approval of Agenda

5a. Consent Agenda Approval

- a) March 21, 2022 Special Board of Trustees Minutes
- b) List of Bills dated April 7, 2022 plus additions
- c) Oakland County West Nile Virus Reimbursement Program Grant
- d) Appoint Jennifer Frederick as Activity Center Advisory Council Member

CHARTER TOWNSHIP OF HIGHLAND SPECIAL BOARD OF TRUSTEES MEETING March 21, 2022 - 6:30 p.m.

The meeting was called to order at 6:33 p.m. with the Pledge of Allegiance.

Roll Call: Rick Hamill, Supervisor Tami Flowers, Clerk Jennifer Frederick, Treasurer Judy Cooper, Trustee Brian Howe, Trustee Beth Lewis, Trustee Joseph Salvia, Trustee

Also Present: Matt Snyder, Lieutenant OCSO

Visitors: 5

Approval of Agenda:

Mrs. Cooper moved to approve the Agenda as presented. Mr. Howe supported, and the motion carried with the following roll call vote: Hamill – yes, Flowers – yes, Frederick – yes, Cooper – yes, Howe – yes, Lewis – yes, Salvia – yes.

Consent Agenda Approval:

- a) March 7, 2022 Board of Trustees Minutes
- b) March 7, 2022 Board of Trustees Closed Session Minutes
- c) List of Bills dated March 24, 2022 plus additions

Receive and File:

a) Financial Report – Revised January 2022

Mrs. Cooper moved to approve the Consent Agenda as presented. Mr. Howe supported, and the motion carried with the following roll call vote: Hamill – yes, Flowers – yes, Frederick – yes, Cooper – yes, Howe – yes, Lewis, Salvia – yes.

Announcements and Information Inquiry:

a) Volunteer Fair Wednesday, March 23, 2022 from 6:00 pm - 8:00 pm, 205 W Livingston, Highland Mi

Public Comment:

Question regarding park land purchase and development of park property.

Public Hearing:

a) Michigan Natural Resources Trust Fund Acquisition Grant Application

Chris Nordstrom from Carlise/Wortman & Associates, Inc. gave an overview of the project.

Charter Township of Highland Unapproved Minutes: March 21, 2022 Regular Board of Trustees Meeting

Public Hearing was opened at 6:48 p.m. Several supportive comments were received. Public Hearing closed at 6:55 p.m.

New Business:

Resolution 22-05 Support of South Hickory Ridge Road Property Acquisition

Ms. Frederick moved to approve Resolution 22-05 Support of South Hickory Ridge Road Property Acquisition as presented. Mrs. Lewis supported, and the motion carried with the following roll call vote: Hamill – yes, Flowers – yes, Frederick – yes, Cooper – yes, Howe – yes, Lewis – Yes, Salvia – yes.

Adjourn:

Supervisor Hamill adjourned the meeting at 7:01 p.m.

Tami Flowers, MiPMC Highland Township Clerk Rick A. Hamill Highland Township Supervisor

NOTIFICATION OF GRANT/PROGRAM APPLICATION

Board Approval for Grant Applications and Renewals:

All applications for Grants or Programs must be approved, prior to application, by the Highland Township Board.

In order to submit your grant application for Board approval, please complete the following information and attach any additional paperwork and forward to the Highland Township Supervisors office.

The Township Board if approved will provide, depending on the requirements of the Grant; a simple Board Motion or Resolution.

	Oakland County West Nile Virus
Complete Name of Grant:	Reimbursement Program
Submitted by:	Karen M. Provo
New Grant or Renewal?	New Grant
Award Notification Received?	Yes
Amount:	\$4,059.48
Fiscal Year:	2022
Duration (if more than one fiscal year)	
Name of Funding Source: (i.e. DNR)	Oakland County Health Department
Federal, State or Local?	County
District Match Required? If yes please describe	No it's a reimbursement
Board Resolution Required?	Yes
Brief Description of Grant:	Enabling Highland Twp. to provide mosquito repellent and dunks to our residents for the prevention of West Nile Virus and other Arboviruses

Questions? Contact Karen Provo provok@highlandtwp.org or 248-887-3791 ext. 3

SUPERVISOR DATE RECEIVED: ____3/23/2022_____



Memorandum

To: Highland Township Board of TrusteesFrom: Rick A. HamillDate: April 4, 2022Re: New Activity Center Advisory Council Member Appointment

I would like to recommend we appoint Township Treasurer, Jennifer Frederick, to the Highland Activity Center Advisory Council.

Motion to appoint Township Treasurer, Jennifer Frederick to the Highland Activity Center Advisory Council.



5b. Receive and File:

Building Department – February 2022 Financial Report – February 2022 Fire Department Report – February 2022 Library Board Minutes – February 2022 Library Director's Report – March 2022 Sheriff's Department Report - February Treasurer's Report – February 2022

HIGHLAND TOWNSHIP BUILDING DEPARTMENT



PERMIT ACTIVITY REPORT February 2022

HIGHLAND TA1: 1390WNSHIP BUILDING DEPARTMENT/PERMIT ACTIVITY REPORT

	February	2022		
TOTAL (fo	prward)			\$30,199
Additiona	Il fees:			
	Building			\$89.00
	Electric			\$134
	Plumbing			
	Heating			
	Licenses & Misc Fees			
			sub total:	\$223
MONTH-E	ND GRAND TOTAL REVENUE			\$30,422
	Total number of all Permits t	o date	This Year: Last Year:	467 245
	Total number of all Electric, F & Hea		This Year: Last Year:	359 171
	Total number of Building per	mits to date:	This Year: Last Year:	102 71
	Total number of New Single-	Family Units:	This Year: Last Year:	2 3
	Total number of Land Use Pe	rmits	This Year: Last Year:	6 3

Respectfully Summitted:

STEVE | TINO Building Official Ordinance Dept Supervisor

This sheet represents the Grand Total Revenue for the month. The TOTAL (forward) represents all new Building, Heating, Electrical, and Plumbing permits for the month. The Additional Fees represent fees that pertain to existing open permits and miscellany.

	-	2020-	2021 HIGH	LAND TO	WNSHI	P BUI	ILDING DEF	PARTMEI	NT		
021	Permits	Fees	2022	Permits	Fees		Permits	Change	%	fee diff	fee % chg
	120	\$21,320	Jan	227	\$30,11	1	January	107	89%	\$8,791	
	125	\$22,152	Feb	240	\$30,42		February	115	92%	\$8,270	
7							March	0	#DIV/0!	SANA SO	Name of Concession, Name of Street, or other
							April	0	#DIV/01	\$0	the second second second second
							May	0	#DIV/01	SO	
							June	0	#DIV/01	50	
							July	0	#DIV/0!	\$0	#DIV/OF
							August	0	#DIV/01	50	
							September	0	#DIV/01	SD	#DIV/0!
							October	0	#DIV/0!	\$0	
							November	0	#DIV/01	\$0	survey of the local division of the local di
							December	0	#DIV/01	\$0	#DIV/01
ls	245	\$43,472	Totals	467	\$60,53	3	Totals	222	91%	\$17,061	39.25%
		PERMITS		■ 2021 ■ 2022	\$30	0,000 - 0,000 - 0,000 -		FEES	5	■ 2 ■ 2	
n Feb			54		\$10	0,000 -l	Feb	1 1	1 1 1	1 1	

HIGHLAND TOWNSHIP BUILDING DEPARTMENT

Permit by Category with Details

Permit.DateIssued Between 2/1/2022 12:00:00 AM AND

Commercial, Renovations Summit Company Inc \$101305 \$0 PB22-004/2 1200 W HIGHLAND RD Complete Home Improvement L \$180000 \$9992 Commercial, Renovations S281305 \$992 2 Deck S281305 \$992 2 Deck \$74000 \$460 1 PB22-0048 273 STEEPLECHASE Lars David Inc \$74000 \$460 1 Deck \$74000 \$460 \$1	Permit #	Address	Applicant	Estimated Value	Permit Fee	# of Permits
PB22-00/2 1200 W HIGHLAND RD Complete Home Improvement L \$180000 \$992 Commercial, Renovations \$281305 \$992 2 Deck \$74000 \$460 1 PB22-0048 2737 STEEPLECHASE Lars David Inc \$74000 \$460 1 Deck \$74000 \$460 1 PB22-0080 1040 HARLEQUIN CT Family Heating Co Inc \$0 \$108 PE22-0081 213 Maple Ave Lite Electric \$0 \$77 PE22-0082 232 Maple Ave Lite Electric \$0 \$77 PE22-0085 192 Birch Lite Electric \$0 \$77 PE22-0085 192 Birch Lite Electric \$0 \$87 PE22-0085 55 WOODRUFF LAKE RD Randazzo Mechanical Hig & CI \$0 \$87 PE22-0084 215 Maple Ave Lite Electric \$0 \$87 PE22-0085 192 Birch Lite Electric \$0 \$87 PE22-0084 215 Maple Ave Lite Electric \$0	Commercia	l, Renovations				
Commercial, Renovations Statute Renovations </td <td>PB22-0041</td> <td>209 N JOHN ST</td> <td>Summit Company Inc</td> <td>\$101305</td> <td>\$0</td> <td></td>	PB22-0041	209 N JOHN ST	Summit Company Inc	\$101305	\$0	
Deck \$74000 \$460 Deck \$774000 \$460 1 Electrical \$74000 \$460 1 PE22-0080 1040 HARLEQUIN CT Family Heating Co Inc \$0 \$108 PE22-0081 213 Maple Ave Lite Electric \$0 \$77 PE22-0082 232 Maple Ave Lite Electric \$0 \$77 PE22-0083 242 Maple Lite Electric \$0 \$77 PE22-0084 239 Maple Ave Lite Electric \$0 \$77 PE22-0085 192 Birch Lite Electric \$0 \$87 PE22-0086 565 WOODRUFF LAKE RD Randazzo Mechanical Htg & CI \$0 \$87 PE22-0087 932 TROON Family Heating Co Inc \$0 \$87 PE22-0088 215 Maple Ave Lite Electric \$0 \$87 PE22-0089 3885 Emerald Park Dr Lite Electric \$0 \$87 PE22-0089 3885 Emerald Park Dr Lite Electric \$0 \$87 PE22-0091 1832 E	PB22-0042	1200 W HIGHLAND RD	Complete Home Improvement L	\$180000	\$992	
PB22-0048 2737 STEEPLECHASE Lars David Inc \$74000 \$460 Deck \$74000 \$460 1 Electrical \$74000 \$460 1 PE22-0080 1040 HARLEQUIN CT Family Heating Co Inc \$0 \$108 \$77 PE22-0081 213 Maple Ave Lite Electric \$0 \$77 \$77 PE22-0082 232 Maple Ave Lite Electric \$0 \$77 PE22-0084 239 Maple Ave Lite Electric \$0 \$77 PE22-0085 192 Birch Lite Electric \$0 \$87 PE22-0085 192 Birch Lite Electric \$0 \$87 PE22-0085 192 Birch Lite Electric \$0 \$87 PE22-0087 932 TROON Family Heating Co Inc \$0 \$87 PE22-0088 215 Maple Ave Lite Electric \$0 \$87 PE22-0089 3885 Emerald Park Dr Lite Electric \$0 \$87 PE22-0090 60 Locust Lite Electri	Commercia	l, Renovations		\$281305	\$992	2
Deck \$7400 \$460 1 Electrical \$777 \$108 \$108 PE22-0080 1040 HARLEQUIN CT Family Heating Co Inc \$0 \$108 PE22-0081 213 Maple Ave Lite Electric \$0 \$777 PE22-0082 232 Maple Ave Lite Electric \$0 \$777 PE22-0083 242 Maple Lite Electric \$0 \$777 PE22-0084 239 Maple Ave Lite Electric \$0 \$877 PE22-0085 192 Birch Lite Electric \$0 \$87 PE22-0086 565 WOODRUFF LAKE RD Randazzo Mechanical Htg & Cl \$0 \$87 PE22-0087 932 TROON Family Heating Co Inc \$0 \$87 PE22-0088 215 Maple Ave Lite Electric \$0 \$87 PE22-0089 3885 Emerald Park Dr Lite Electric \$0 \$87 PE22-0090 60 Locust Lite Electric \$0 \$87 PE22-0091 1832 ELKRIDGE CT Robin Aire Htg &Clg \$0	Deck					
Electrical PE22-0080 1040 HARLEQUIN CT Family Heating Co Inc \$0 \$108 PE22-0081 213 Maple Ave Lite Electric \$0 \$77 PE22-0082 232 Maple Ave Lite Electric \$0 \$77 PE22-0083 242 Maple Lite Electric \$0 \$77 PE22-0084 239 Maple Ave Lite Electric \$0 \$77 PE22-0085 192 Birch Lite Electric \$0 \$87 PE22-0086 565 WOODRUFF LAKE RD Randazzo Mechanical Htg & Cl \$0 \$87 PE22-0087 932 TROON Family Heating Co Inc \$0 \$87 PE22-0080 8185 Emerald Park Dr Lite Electric \$0 \$87 PE22-0080 8185 Emerald Park Dr Lite Electric \$0 \$87 PE22-0090 60 Locust Lite Electric \$0 \$87 PE22-0091 1832 ELKRIDGE CT Robin Aire Htg &Clg \$0 \$81 PE22-0092 305 JACKSON BLVD Oak Electric Service Inc \$0 \$81 </td <td>PB22-0048</td> <td>2737 STEEPLECHASE</td> <td>Lars David Inc</td> <td>\$74000</td> <td>\$460</td> <td></td>	PB22-0048	2737 STEEPLECHASE	Lars David Inc	\$74000	\$460	
PE22-0080 1040 HARLEQUIN CT Family Heating Co Inc \$0 \$108 PE22-0081 213 Maple Ave Lite Electric \$0 \$77 PE22-0082 232 Maple Ave Lite Electric \$0 \$77 PE22-0083 242 Maple Lite Electric \$0 \$77 PE22-0084 239 Maple Ave Lite Electric \$0 \$77 PE22-0085 192 Birch Lite Electric \$0 \$87 PE22-0086 565 WOODRUFF LAKE RD Randazzo Mechanical Htg & C1 \$0 \$57 PE22-0087 932 TROON Family Heating Co Inc \$0 \$108 PE22-0088 215 Maple Ave Lite Electric \$0 \$87 PE22-0089 3885 Emerald Park Dr Lite Electric \$0 \$87 PE22-0090 60 Locust Lite Electric \$0 \$87 PE22-0091 1832 ELKRIDGE CT Robin Aire Htg &C1g \$0 \$81 PE22-0092 305 JACKSON BLVD Oak Electric Service Inc \$0 \$81 PE22-0093 148 Beech Ave Capitol Supply & Service \$0 \$81	Deck			\$74000	\$460	
PE22-0081213 Maple AveLite Electric\$0\$77PE22-0082232 Maple AveLite Electric\$0\$77PE22-0083242 MapleLite Electric\$0\$77PE22-0084239 Maple AveLite Electric\$0\$77PE22-0085192 BirchLite Electric\$0\$87PE22-0086565 WOODRUFF LAKE RDRandazzo Mechanical Htg & Cl\$0\$87PE22-0087932 TROONFamily Heating Co Inc\$0\$87PE22-0088215 Maple AveLite Electric\$0\$87PE22-00993885 Emerald Park DrLite Electric\$0\$87PE22-009060 LocustLite Electric\$0\$87PE22-00911832 ELKRIDGE CTRobin Aire Htg &Clg\$0\$81PE22-00923305 JACKSON BLVDOak Electric Service Inc\$0\$81PE22-0093148 Beech AveCapitol Supply & Service\$0\$81PE22-0094200 BirchCapitol Supply & Service\$0\$87PE22-0095241 Kelly CtARI\$0\$92PE22-00962203 Mac LarenLite Electric\$0\$87PE22-00972449 W Bruce CtLite Electric\$0\$87PE22-0098204 NormanLite Electric\$0\$87PE22-00992301 Mac LarenLite Electric\$0\$87PE22-01002712 StewardLite Electric\$0\$87PE22-01012343 S Dundee Ct.Lite Electric\$0\$87	Electrical					
PE22-0082 232 Maple Ave Lite Electric \$0 \$77 PE22-0083 242 Maple Lite Electric \$0 \$77 PE22-0084 239 Maple Ave Lite Electric \$0 \$77 PE22-0085 192 Birch Lite Electric \$0 \$87 PE22-0086 565 WOODRUFF LAKE RD Randazzo Mechanical Htg & Cl \$0 \$87 PE22-0087 932 TROON Family Heating Co Inc \$0 \$87 PE22-0083 215 Maple Ave Lite Electric \$0 \$87 PE22-0084 215 Maple Ave Lite Electric \$0 \$87 PE22-0085 3885 Emerald Park Dr Lite Electric \$0 \$87 PE22-0090 60 Locust Lite Electric Service Inc \$0 \$87 PE22-0091 1832 ELKRIDGE CT Robin Aire Htg &Clg \$0 \$81 PE22-0092 305 JACKSON BLVD Oak Electric Service Inc \$0 \$81 PE22-0094 200 Birch Capitol Supply & Service \$0 \$81 PE22-0095 241 Kelly Ct ARI \$0 \$87 PE22-0096	PE22-0080	1040 HARLEQUIN CT	Family Heating Co Inc	\$0	\$108	
PE22-0083242 MapleLite Electric\$0\$77PE22-0084239 Maple AveLite Electric\$0\$77PE22-0085192 BirchLite Electric\$0\$87PE22-0086565 WOODRUFF LAKE RDRandazzo Mechanical Htg & Cl\$0\$57PE22-0087932 TROONFamily Heating Co Inc\$0\$108PE22-0088215 Maple AveLite Electric\$0\$87PE22-00893885 Emerald Park DrLite Electric\$0\$87PE22-009060 LocustLite Electric\$0\$87PE22-00911832 ELKRIDGE CTRobin Aire Htg &Clg\$0\$45PE22-00923305 JACKSON BLVDOak Electric Service Inc\$0\$81PE22-0093148 Beech AveCapitol Supply & Service\$0\$81PE22-0094200 BirchCapitol Supply & Service\$0\$87PE22-0095241 Kelly CtARI\$0\$92PE22-0096203 Mac LarenLite Electric\$0\$87PE22-00972449 W Bruce CtLite Electric\$0\$87PE22-0098204 NormanLite Electric\$0\$87PE22-01092301 Mac LarenLite Electric\$0\$87PE22-01012343 S Dundee Ct.Lite Electric\$0\$87PE22-01022817 MacDuff CtLite Electric\$0\$87PE22-0132020 TMac LarenLite Electric\$0\$87PE22-01032207 Mac LarenLite Electric\$0\$87 <tr< td=""><td>PE22-0081</td><td>213 Maple Ave</td><td>Lite Electric</td><td>\$0</td><td>\$77</td><td></td></tr<>	PE22-0081	213 Maple Ave	Lite Electric	\$0	\$77	
PE22-0084239 Maple AveLite Electric\$0\$77PE22-0085192 BirchLite Electric\$0\$87PE22-0086565 WOODRUFF LAKE RDRandazzo Mechanical Htg & Cl\$0\$57PE22-0087932 TROONFamily Heating Co Inc\$0\$108PE22-0088215 Maple AveLite Electric\$0\$87PE22-00893885 Emerald Park DrLite Electric\$0\$87PE22-009060 LocustLite Electric\$0\$87PE22-00911832 ELKRIDGE CTRobin Aire Htg &Clg\$0\$45PE22-00923305 JACKSON BLVDOak Electric Service Inc\$0\$81PE22-0093148 Beech AveCapitol Supply & Service\$0\$81PE22-0094200 BirchCapitol Supply & Service\$0\$87PE22-0095241 Kelly CtARI\$0\$92PE22-0096203 Mac LarenLite Electric\$0\$87PE22-00972449 W Bruce CtLite Electric\$0\$87PE22-0098204 NormanLite Electric\$0\$87PE22-00992301 Mac LarenLite Electric\$0\$87PE22-01012343 S Dundee Ct.Lite Electric\$0\$87PE22-01122817 MacDuff CtLite Electric\$0\$87PE22-0122207 Mac LarenLite Electric\$0\$87PE22-01332207 Mac LarenLite Electric\$0\$87PE22-01032207 Mac LarenLite Electric\$0\$87 <td>PE22-0082</td> <td>232 Maple Ave</td> <td>Lite Electric</td> <td>\$0</td> <td>\$77</td> <td></td>	PE22-0082	232 Maple Ave	Lite Electric	\$0	\$77	
PE22-0085192 BirchLite Electric\$0\$87PE22-0086565 WOODRUFF LAKE RDRandazzo Mechanical Htg & Cl\$0\$57PE22-0087932 TROONFamily Heating Co Inc\$0\$108PE22-0088215 Maple AveLite Electric\$0\$87PE22-00933885 Emerald Park DrLite Electric\$0\$87PE22-009460 LocustLite Electric\$0\$87PE22-009560 LocustLite Electric\$0\$87PE22-00911832 ELKRIDGE CTRobin Aire Htg &Clg\$0\$45PE22-00923305 JACKSON BLVDOak Electric Service Inc\$0\$81PE22-0093148 Beech AveCapitol Supply & Service\$0\$81PE22-0094200 BirchCapitol Supply & Service\$0\$81PE22-0095241 Kelly CtARI\$0\$92PE22-00962203 Mac LarenLite Electric\$0\$87PE22-00972449 W Bruce CtLite Electric\$0\$87PE22-0098204 NormanLite Electric\$0\$87PE22-00993301 Mac LarenLite Electric\$0\$87PE22-01002712 StewardLite Electric\$0\$87PE22-0112343 S Dundee Ct.Lite Electric\$0\$87PE22-0122817 MacDuff CtLite Electric\$0\$87PE22-0132207 Mac LarenLite Electric\$0\$87PE22-01032207 Mac LarenLite Electric\$0\$87 <t< td=""><td>PE22-0083</td><td>242 Maple</td><td>Lite Electric</td><td>\$0</td><td>\$77</td><td></td></t<>	PE22-0083	242 Maple	Lite Electric	\$0	\$77	
PE22-0086565 WOODRUFF LAKE RDRandazzo Mechanical Htg & Cl\$0\$57PE22-0087932 TROONFamily Heating Co Inc\$0\$108PE22-0088215 Maple AveLite Electric\$0\$87PE22-00993885 Emerald Park DrLite Electric\$0\$87PE22-009060 LocustLite Electric\$0\$87PE22-00911832 ELKRIDGE CTRobin Aire Htg &Clg\$0\$45PE22-00923305 JACKSON BLVDOak Electric Service Inc\$0\$81PE22-0093148 Beech AveCapitol Supply & Service\$0\$81PE22-0094200 BirchCapitol Supply & Service\$0\$81PE22-0095241 Kelly CtARI\$0\$92PE22-0096203 Mac LarenLite Electric\$0\$87PE22-00972449 W Bruce CtLite Electric\$0\$87PE22-00982004 NormanLite Electric\$0\$87PE22-00992301 Mac LarenLite Electric\$0\$87PE22-01002712 StewardLite Electric\$0\$87PE22-01012343 S Dundee Ct.Lite Electric\$0\$87PE22-01022817 MacDuff CtLite Electric\$0\$87PE22-01032817 MacDuff CtLite Electric\$0\$87PE22-01032207 Mac LarenLite Electric\$0\$87PE22-01042817 MacDuff CtLite Electric\$0\$87PE22-01052817 MacDuff CtLite Electric\$0\$87	PE22-0084	239 Maple Ave	Lite Electric	\$0	\$77	
PE22-0087932 TROONFamily Heating Co Inc\$0\$108PE22-0088215 Maple AveLite Electric\$0\$87PE22-00993885 Emerald Park DrLite Electric\$0\$87PE22-009060 LocustLite Electric\$0\$87PE22-00911832 ELKRIDGE CTRobin Aire Htg &Clg\$0\$45PE22-00923305 JACKSON BLVDOak Electric Service Inc\$0\$81PE22-0093148 Beech AveCapitol Supply & Service\$0\$81PE22-0094200 BirchCapitol Supply & Service\$0\$81PE22-0095241 Kelly CtARI\$0\$92PE22-00962203 Mac LarenLite Electric\$0\$87PE22-00972449 W Bruce CtLite Electric\$0\$87PE22-0098204 NormanLite Electric\$0\$87PE22-00992301 Mac LarenLite Electric\$0\$87PE22-01002712 StewardLite Electric\$0\$87PE22-0112343 S Dundee Ct.Lite Electric\$0\$87PE22-0122817 MacDuff CtLite Electric\$0\$87PE22-0132007 Mac LarenLite Electric\$0\$87PE22-01022817 MacDuff CtLite Electric\$0\$87PE22-01032007 Mac LarenLite Electric\$0\$87PE22-01042007 Mac LarenLite Electric\$0\$87PE22-01052017 Mac LarenLite Electric\$0\$87PE22-010	PE22-0085	192 Birch	Lite Electric	\$0	\$87	
PE22-0088215 Maple AveLite Electric\$0\$87PE22-00893885 Emerald Park DrLite Electric\$0\$87PE22-009060 LocustLite Electric\$0\$87PE22-00911832 ELKRIDGE CTRobin Aire Htg &Clg\$0\$45PE22-00923305 JACKSON BLVDOak Electric Service Inc\$0\$81PE22-0093148 Beech AveCapitol Supply & Service\$0\$81PE22-0094200 BirchCapitol Supply & Service\$0\$81PE22-0095241 Kelly CtARI\$0\$92PE22-00962203 Mac LarenLite Electric\$0\$87PE22-00972449 W Bruce CtLite Electric\$0\$87PE22-0098204 NormanLite Electric\$0\$87PE22-01092301 Mac LarenLite Electric\$0\$87PE22-01002712 StewardLite Electric\$0\$87PE22-01012343 S Dundee Ct.Lite Electric\$0\$87PE22-01022817 MacDuff CtLite Electric\$0\$87PE22-01032207 Mac LarenLite Electric\$0\$87PE22-01042343 S Dundee Ct.Lite Electric\$0\$87PE22-01052207 Mac LarenLite Electric\$0\$87PE22-01022817 MacDuff CtLite Electric\$0\$87PE22-01032207 Mac LarenLite Electric\$0\$87PE22-01032207 Mac LarenLite Electric\$0\$87PE22-0	PE22-0086	565 WOODRUFF LAKE RD	Randazzo Mechanical Htg & Cl	\$0	\$57	
PE22-00893885 Emerald Park DrLite Electric\$0\$87PE22-009060 LocustLite Electric\$0\$87PE22-00911832 ELKRIDGE CTRobin Aire Htg &Clg\$0\$45PE22-00923305 JACKSON BLVDOak Electric Service Inc\$0\$113PE22-0093148 Beech AveCapitol Supply & Service\$0\$81PE22-0094200 BirchCapitol Supply & Service\$0\$81PE22-0095241 Kelly CtARI\$0\$92PE22-00962203 Mac LarenLite Electric\$0\$87PE22-00972449 W Bruce CtLite Electric\$0\$87PE22-0098204 NormanLite Electric\$0\$87PE22-01092301 Mac LarenLite Electric\$0\$87PE22-01002712 StewardLite Electric\$0\$87PE22-01012343 S Dundee Ct.Lite Electric\$0\$87PE22-01022817 MacDuff CtLite Electric\$0\$87PE22-01032207 Mac LarenLite Electric\$0\$87PE22-01042343 S Dundee Ct.Lite Electric\$0\$87PE22-01052207 Mac LarenLite Electric\$0\$87PE22-01022817 MacDuff CtLite Electric\$0\$87PE22-01032207 Mac LarenLite Electric\$0\$87PE22-01032207 Mac LarenLite Electric\$0\$87PE22-01032207 Mac LarenLite Electric\$0\$87PE22	PE22-0087	932 TROON	Family Heating Co Inc	\$0	\$108	
PE22-009060 LocustLite Electric\$0\$87PE22-00911832 ELKRIDGE CTRobin Aire Htg &Clg\$0\$45PE22-00923305 JACKSON BLVDOak Electric Service Inc\$0\$113PE22-0093148 Beech AveCapitol Supply & Service\$0\$81PE22-0094200 BirchCapitol Supply & Service\$0\$81PE22-0095241 Kelly CtARI\$0\$92PE22-00962203 Mac LarenLite Electric\$0\$87PE22-00972449 W Bruce CtLite Electric\$0\$87PE22-0098204 NormanLite Electric\$0\$87PE22-01092301 Mac LarenLite Electric\$0\$87PE22-01002712 StewardLite Electric\$0\$87PE22-0112343 S Dundee Ct.Lite Electric\$0\$87PE22-0122817 MacDuff CtLite Electric\$0\$87PE22-0132007 Mac LarenLite Electric\$0\$87PE22-0132007 Mac LarenLite Electric\$0\$87PE22-0132207 Mac LarenLite Electric\$0\$87PE22-0132207 Mac LarenLite Electric\$0\$87PE22-0132207 Mac LarenLite Electric\$0\$87PE22-0132207 Mac LarenLite Electric\$0\$87PE22-0132007 Mac LarenLite Electric\$0\$87PE22-0132007 Mac LarenLite Electric\$0\$87PE22-0142007 Ma	PE22-0088	215 Maple Ave	Lite Electric	\$0	\$87	
PE22-00911832 ELKRIDGE CTRobin Aire Htg &Clg\$0\$45PE22-00923305 JACKSON BLVDOak Electric Service Inc\$0\$113PE22-0093148 Beech AveCapitol Supply & Service\$0\$81PE22-0094200 BirchCapitol Supply & Service\$0\$81PE22-0095241 Kelly CtARI\$0\$92PE22-00962203 Mac LarenLite Electric\$0\$87PE22-00972449 W Bruce CtLite Electric\$0\$87PE22-0098204 NormanLite Electric\$0\$87PE22-01092301 Mac LarenLite Electric\$0\$87PE22-01002712 StewardLite Electric\$0\$87PE22-0112343 S Dundee Ct.Lite Electric\$0\$87PE22-0122817 MacDuff CtLite Electric\$0\$87PE22-0132207 Mac LarenLite Electric\$0\$87PE22-014240	PE22-0089	3885 Emerald Park Dr	Lite Electric	\$0	\$87	
PE22-00923305 JACKSON BLVDOak Electric Service Inc\$0\$113PE22-0093148 Beech AveCapitol Supply & Service\$0\$81PE22-0094200 BirchCapitol Supply & Service\$0\$81PE22-0095241 Kelly CtARI\$0\$92PE22-00962203 Mac LarenLite Electric\$0\$87PE22-00972449 W Bruce CtLite Electric\$0\$87PE22-0098204 NormanLite Electric\$0\$87PE22-01092301 Mac LarenLite Electric\$0\$87PE22-01002712 StewardLite Electric\$0\$87PE22-01012343 S Dundee Ct.Lite Electric\$0\$87PE22-01022817 MacDuff CtLite Electric\$0\$87PE22-01032207 Mac LarenLite Electric\$0\$87PE22-01042817 MacDuff CtLite Electric\$0\$87PE22-01052007 Mac LarenLite Electric\$0\$87PE22-01042817 MacDuff CtLite Electric\$0\$87PE22-01052007 Mac LarenLite Electric\$0\$87PE22-01032007 Mac LarenLite Electric\$0\$87PE22-01032007 Mac LarenLite Electric\$0\$87PE22-01032007 Mac LarenLite Electric\$0\$87	PE22-0090	60 Locust	Lite Electric	\$0	\$87	
PE22-0093148 Beech AveCapitol Supply & Service\$0\$81PE22-0094200 BirchCapitol Supply & Service\$0\$81PE22-0095241 Kelly CtARI\$0\$92PE22-00962203 Mac LarenLite Electric\$0\$87PE22-00972449 W Bruce CtLite Electric\$0\$87PE22-0098204 NormanLite Electric\$0\$87PE22-00992301 Mac LarenLite Electric\$0\$87PE22-01002712 StewardLite Electric\$0\$87PE22-01012343 S Dundee Ct.Lite Electric\$0\$87PE22-01022817 MacDuff CtLite Electric\$0\$87PE22-01032207 Mac LarenLite Electric\$0\$87PE22-01042817 MacDuff CtLite Electric\$0\$87PE22-01032207 Mac LarenLite Electric\$0\$87	PE22-0091	1832 ELKRIDGE CT	Robin Aire Htg &Clg	\$0	\$45	
PE22-0094200 BirchCapitol Supply & Service\$0\$81PE22-0095241 Kelly CtARI\$0\$92PE22-00962203 Mac LarenLite Electric\$0\$87PE22-00972449 W Bruce CtLite Electric\$0\$87PE22-0098204 NormanLite Electric\$0\$87PE22-01092301 Mac LarenLite Electric\$0\$87PE22-01002712 StewardLite Electric\$0\$87PE22-01012343 S Dundee Ct.Lite Electric\$0\$87PE22-01022817 MacDuff CtLite Electric\$0\$87PE22-01032207 Mac LarenLite Electric\$0\$87	PE22-0092	3305 JACKSON BLVD	Oak Electric Service Inc	\$0	\$113	
PE22-0095241 Kelly CtARI\$0\$92PE22-00962203 Mac LarenLite Electric\$0\$87PE22-00972449 W Bruce CtLite Electric\$0\$87PE22-0098204 NormanLite Electric\$0\$87PE22-00992301 Mac LarenLite Electric\$0\$87PE22-01002712 StewardLite Electric\$0\$87PE22-01012343 S Dundee Ct.Lite Electric\$0\$87PE22-01022817 MacDuff CtLite Electric\$0\$87PE22-01032207 Mac LarenLite Electric\$0\$87PE22-01042107 Mac LarenLite Electric\$0\$87PE22-01052817 MacDuff CtLite Electric\$0\$87PE22-01042007 Mac LarenLite Electric\$0\$87PE22-01052007 Mac LarenLite E	PE22-0093	148 Beech Ave	Capitol Supply & Service	\$0	\$81	
PE22-00962203 Mac LarenLite Electric\$0\$87PE22-00972449 W Bruce CtLite Electric\$0\$87PE22-0098204 NormanLite Electric\$0\$87PE22-00992301 Mac LarenLite Electric\$0\$87PE22-01002712 StewardLite Electric\$0\$87PE22-01012343 S Dundee Ct.Lite Electric\$0\$87PE22-01022817 MacDuff CtLite Electric\$0\$87PE22-01032207 Mac LarenLite Electric\$0\$87	PE22-0094	200 Birch	Capitol Supply & Service	\$0	\$8 1	
PE22-00972449 W Bruce CtLite Electric\$0\$87PE22-0098204 NormanLite Electric\$0\$87PE22-00992301 Mac LarenLite Electric\$0\$87PE22-01002712 StewardLite Electric\$0\$87PE22-01012343 S Dundee Ct.Lite Electric\$0\$87PE22-01022817 MacDuff CtLite Electric\$0\$87PE22-01032207 Mac LarenLite Electric\$0\$87	PE22-0095	241 Kelly Ct	ARI	\$0	\$92	
PE22-0098204 NormanLite Electric\$0\$87PE22-00992301 Mac LarenLite Electric\$0\$87PE22-01002712 StewardLite Electric\$0\$87PE22-01012343 S Dundee Ct.Lite Electric\$0\$87PE22-01022817 MacDuff CtLite Electric\$0\$87PE22-01032207 Mac LarenLite Electric\$0\$87	PE22-0096	2203 Mac Laren	Lite Electric	\$0	\$87	
PE22-00992301 Mac LarenLite Electric\$0\$87PE22-01002712 StewardLite Electric\$0\$87PE22-01012343 S Dundee Ct.Lite Electric\$0\$87PE22-01022817 MacDuff CtLite Electric\$0\$87PE22-01032207 Mac LarenLite Electric\$0\$87	PE22-0097	2449 W Bruce Ct	Lite Electric	\$0	\$87	
PE22-01002712 StewardLite Electric\$0\$87PE22-01012343 S Dundee Ct.Lite Electric\$0\$87PE22-01022817 MacDuff CtLite Electric\$0\$87PE22-01032207 Mac LarenLite Electric\$0\$87	PE22-0098	204 Norman	Lite Electric	\$0	\$87	
PE22-01012343 S Dundee Ct.Lite Electric\$0\$87PE22-01022817 MacDuff CtLite Electric\$0\$87PE22-01032207 Mac LarenLite Electric\$0\$87	PE22-0099	2301 Mac Laren	Lite Electric	\$0	\$87	
PE22-01022817 MacDuff CtLite Electric\$0\$87PE22-01032207 Mac LarenLite Electric\$0\$87	PE22-0100	2712 Steward	Lite Electric	\$0	\$87	
PE22-0103 2207 Mac Laren Lite Electric \$0 \$87	PE22-0101	2343 S Dundee Ct.	Lite Electric	\$0	\$87	
	PE22-0102	2817 MacDuff Ct	Lite Electric	\$0	\$87	
PE22-0104 2255 Douglas Lite Electric \$0 \$87	PE22-0103	2207 Mac Laren	Lite Electric	\$0	\$87	
	PE22-0104	2255 Douglas	Lite Electric	\$0	\$87	

HIGHLAND TOWNSHIP BUILDING DEPARTMENT

Permit by Category with Details

Permit.DateIssued Between 2/1/2022 12:00:00 AM AND

Permit #	Address	Applicant	Estimated Value	Permit Fee	# of Permits
PE22-0105	1621 HIDDEN VALLEY DR	Synergy Electric LLC	\$0	\$84	
PE22-0106	2530 E HIGHLAND RD	Dave's Electric Services Inc	\$0	\$89	
PE22-0107	2675 S MILFORD RD Suite B	Sign Fabricators Susan M. White	\$0	\$95	
PE22-0108	136 INVERNESS	Energy Electric	\$0	\$144	
PE22-0109	2675 S MILFORD RD Suite D	Sign Fabricators Susan M. White	\$0	\$95	
PE22-0110	2025 ROWE RD	LOBBESTAEL, ANDREW J	\$0	\$236	
PE22-0111	177 Birch Ave	Capitol Supply & Service	\$0	\$81	
PE22-0112	221 Maple	Capitol Supply & Service	\$0	\$81	
PE22-0113	211 Maple	Capitol Supply & Service	\$0	\$81	
PE22-0114	202 Birch	Capitol Supply & Service	\$0	\$81	
PE22-0115	2817 MacDuff Ct	Chapple Electric Inc	\$0	\$74	
PE22-0116	1374 BLUE HERON DR	Robin Aire Htg &Clg	\$0	\$64	
PE22-0117	3390 RIDGE RD	Askar Heating and Cooling LLC	\$0	\$64	
PE22-0118	205 N JOHN ST	Douglas Electric	\$0	\$15	
PE22-0119	2544 CANTERWOOD	Westborn Electric LLC	\$0	\$99	
PE22-0120	2358 CANTERWOOD	Westborn Electric LLC	\$0	\$84	
PE22-0121	4235 HUNTERS DR	JW Shaw Electric	\$0	\$107	
PE22-0122	6588 N MILFORD RD	Cox Electric	\$0	\$59	
PE22-0123	209 N JOHN ST	Douglas Electric	\$0	\$0	
PE22-0124	2501 ROWE RD	Family Heating Co Inc	\$0	\$74	
PE22-0125	2712 Steward	Chapple Electric Inc	\$0	\$74	
PE22-0126	280 N HICKORY RIDGE RD	Magnum Electric Assoc Inc	\$0	\$134	
PE22-0127	4145 WOODCOCK WAY	SELDON, WILLIAM	\$0	\$209	
PE22-0128	558 MIDDLE RD	Absotemp Climate Control Inc	\$0	\$54	
PE22-0129	3134 BEL AIRE DR	Generator Supercenter	\$0	\$92	
PE22-0130	304 Tamarack	Lite Electric	\$0	\$87	
PE22-0131	3500 RIDGE RD	Budget Electric & Generators	\$0	\$107	
PE22-0132	322 CARNOUSTIE	Robin Aire Htg &Clg	\$0	\$75	
PE22-0133	85 W Grant Ct	Lite Electric	\$0	\$87	
PE22-0134	2908 W Loch Lomond	Lite Electric	\$0	\$87	
PE22-0135	2310 S Dundee	Lite Electric	\$0	\$87	
PE22-0136	2680 Loch Lomond	Chapple Electric Inc	\$0	\$74	
PE22-0137	2466 E Duncan	Chapple Electric Inc	\$0	\$74	
PE22-0138	2728 Steward	Chapple Electric Inc	\$0	\$74	
PE22-0139	2654 E Campbell	Chapple Electric Inc	\$0	\$74	

HIGHLAND TOWNSHIP BUILDING DEPARTMENT

Permit by Category with Details

Permit.DateIssued Between 2/1/2022 12:00:00 AM AND

Permit #	Address	2/28/2022 11:59:59 PM Applicant	Estimated Value	Permit Fee	# of Permits
PE22-0140	2532 W Sinclair Ct	Chapple Electric Inc	\$0	\$74	
PE22-0141	2368 S Baird Ct	Chapple Electric Inc	\$0	\$74	
PE22-0142	2374 S Baird Dr	Chapple Electric Inc	\$0	\$74	
PE22-0143	242 Maple	Capitol Supply & Service	\$0	\$81	
PE22-0144	212 Maple	Capitol Supply & Service	\$0	\$81	
PE22-0145	77 Ash	Capitol Supply & Service	\$0	\$81	
PE22-0146	92 Locust	Capitol Supply & Service	\$0	\$81	
PE22-0147	192 Birch	Capitol Supply & Service	\$0	\$81	
PE22-0148	206 Hemlock Blvd	Capitol Supply & Service	\$0	\$81	
PE22-0149	296 Tamarack	Lite Electric	\$0	\$87	
PE22-0150	2100 LAKE CT	Family Heating Co Inc	\$0	\$54	
PE22-0151	3660 Emerald Park Dr	K J Electric	\$0	\$87	
PE22-0152	42 Ash Ave	Capitol Supply & Service	\$0	\$81	
PE22-0153	213 Maple Ave	Capitol Supply & Service	\$0	\$81	
PE22-0154	166 Birch	Capitol Supply & Service	\$0	\$81	
PE22-0155	153 Beech Ave	Capitol Supply & Service	\$0	\$81	
PE22-0156	186 Oak Ave	Capitol Supply & Service	\$0	\$81	
PE22-0157	91 Locust	Capitol Supply & Service	\$0	\$8 1	
PE22-0158	90 Locust	Capitol Supply & Service	\$0	\$81	
PE22-0159	164 Birch	Capitol Supply & Service	\$0	\$81	
PE22-0160	185 Oak Ave	Capitol Supply & Service	\$0	\$81	
PE22-0161	232 Maple Ave	Capitol Supply & Service	\$0	\$81	
PE22-0162	58 Linden Ave	Capitol Supply & Service	\$0	\$81	
PE22-0163	1990 DEACONS WAY	Landry and Sons Electrical	\$0	\$117	
PE22-0164	1325 Plover Dr	Dubs Electric	\$0	\$503	
PE22-0165	1363 Wind Valley	Dubs Electric	\$0	\$485	
PE22-0166	2325 Mac Laren	Lite Electric	\$0	\$87	
PE22-0167	2295 Mead	Lite Electric	\$0	\$87	
PE22-0168	2321 Mac Laren	Lite Electric	\$0	\$87	
PE22-0169	2387 Douglas	Lite Electric	\$0	\$87	
Electrical			\$0	\$8500	90
Mechanical					
PM22-0069	1040 HARLEQUIN CT	Family Heating Co Inc	\$0	\$123	
PM22-0070	565 WOODRUFF LAKE RD	Randazzo Mechanical Htg & Cl	\$0	\$129	

HIGHLAND TOWNSHIP BUILDING DEPARTMENT

Permit by Category with Details

Permit.DateIssued Between 2/1/2022 12:00:00 AM AND

Permit #	Address	Applicant	Estimated Value	Permit Fee	# of Permits
PM22-0071	932 TROON	Family Heating Co Inc	\$0	\$123	
PM22-0072	2817 MacDuff Ct	Mobile & Modular Homes Inc	\$0	\$87	
PM22-0073	2207 Mac Laren	Mobile & Modular Homes Inc	\$0	\$87	
PM22-0074	2255 Douglas	Mobile & Modular Homes Inc	\$0	\$87	
PM22-0075	60 Locust	Mobile & Modular Homes Inc	\$0	\$87	
PM22-0076	215 Maple Ave	Mobile & Modular Homes Inc	\$0	\$87	
PM22-0077	2321 Mac Laren	Mobile & Modular Homes Inc	\$0	\$87	
PM22-0078	2387 Douglas	Mobile & Modular Homes Inc	\$0	\$87	
PM22-0079	2295 Mead	Mobile & Modular Homes Inc	\$0	\$87	
PM22-0080	2325 Mac Laren	Mobile & Modular Homes Inc	\$0	\$87	
PM22-0081	1363 Wind Valley	Fireclass LLC	\$0	\$231	
PM22-0082	3954 PRESIDENTIAL WAY	Family Heating Co Inc	\$0	\$92	
PM22-0083	1832 ELKRIDGE CT	Robin Aire Htg &Clg	\$0	\$85	
PM22-0084	1915 LAKEVIEW LN	Burning Inspirations LLC	\$0	\$101	
PM22-0085	3305 JACKSON BLVD	Oak Electric Service Inc	\$0	\$168	
PM22-0086	148 Beech Ave	Capitol Supply & Service	\$0	\$102	
PM22-0087	200 Birch	Capitol Supply & Service	\$0	\$102	
PM22-0088	2025 ROWE RD	LOBBESTAEL, ANDREW J	\$0	\$240	
PM22-0089	177 Birch Ave	Capitol Supply & Service	\$0	\$102	
PM22-0090	221 Maple	Capitol Supply & Service	\$0	\$102	
PM22-0091	211 Maple	Capitol Supply & Service	\$0	\$102	
PM22-0092	202 Birch	Capitol Supply & Service	\$0	\$102	
PM22-0093	1374 BLUE HERON DR	Robin Aire Htg &Clg	\$0	\$169	
PM22-0094	3390 RIDGE RD	Askar Heating and Cooling LLC	\$0	\$184	
PM22-0095	292 Walnut	Mobile & Modular Homes Inc	\$0	\$87	
PM22-0096	2310 S Dundee	Mobile & Modular Homes Inc	\$0	\$87	
PM22-0097	304 Tamarack	Mobile & Modular Homes Inc	\$0	\$87	
PM22-0098	85 W Grant Ct	Mobile & Modular Homes Inc	\$0	\$87	
PM22-0099	296 Tamarack	Mobile & Modular Homes Inc	\$0	\$87	
PM22-0100	2908 W Loch Lomond	Mobile & Modular Homes Inc	\$0	\$87	
PM22-0101	2544 CANTERWOOD	Osburn Services Inc	\$0	\$123	
PM22-0102	2358 CANTERWOOD	Osburn Services Inc	\$0	\$123	
PM22-0103	3160 Woodland Ridge Trl	Fireclass LLC	\$0	\$231	
PM22-0104	219 Maple Ave	Mobile & Modular Homes Inc	\$0	\$87	
PM22-0105	204 Birch	Mobile & Modular Homes Inc	\$0	\$87	

HIGHLAND TOWNSHIP BUILDING DEPARTMENT

Permit by Category with Details

Permit.DateIssued Between 2/1/2022 12:00:00 AM AND

Permit #	Address	2/28/2022 11:59:59 PM Applicant	Estimated Value	Permit Fee	# of Permits
PM22-0106	287 Walnut	Mobile & Modular Homes Inc	\$0	\$87	
PM22-0107	266 Spruce	Mobile & Modular Homes Inc	\$0	\$87	
PM22-0108	257 Spruce Ave	Mobile & Modular Homes Inc	\$0	\$87	
PM22-0109	230 Maple Ave	Mobile & Modular Homes Inc	\$0	\$87	
PM22-0110	3660 Emerald Park Dr	Turning Point Companies, LLC	\$0	\$87	
PM22-0111	558 MIDDLE RD	Absotemp Climate Control Inc	\$0	\$179	
PM22-0112	295 Tamarack	Mobile & Modular Homes Inc	\$0	\$87	
PM22-0113	3500 RIDGE RD	Budget Electric & Generators	\$0	\$138	
PM22-0114	322 CARNOUSTIE	Robin Aire Htg &Clg	\$0	\$169	
PM22-0115	242 Maple	Capitol Supply & Service	\$0	\$102	
PM22-0116	212 Maple	Capitol Supply & Service	\$0	\$102	
PM22-0117	77 Ash	Capitol Supply & Service	\$0	\$102	
PM22-0118	92 Locust	Capitol Supply & Service	\$0	\$102	
PM22-0119	192 Birch	Capitol Supply & Service	\$0	\$102	
PM22-0120	206 Hemlock Blvd	Capitol Supply & Service	\$0	\$102	
PM22-0121	1562 PETTIBONE LAKE RD	Hi-Tech Heating and Cooling	\$0	\$255	
PM22-0122	2100 LAKE CT	Family Heating Co Inc	\$0	\$102	
PM22-0123	42 Ash Ave	Capitol Supply & Service	\$0	\$102	
PM22-0124	213 Maple Ave	Capitol Supply & Service	\$0	\$102	
PM22-0125	166 Birch	Capitol Supply & Service	\$0	\$102	
PM22-0126	153 Beech Ave	Capitol Supply & Service	\$0	\$102	
PM22-0127	186 Oak Ave	Capitol Supply & Service	\$0	\$102	
PM22-0128	91 Locust	Capitol Supply & Service	\$0	\$102	
PM22-0129	90 Locust	Capitol Supply & Service	\$0	\$102	
PM22-0130	164 Birch	Capitol Supply & Service	\$0	\$102	
PM22-0131	185 Oak Ave	Capitol Supply & Service	\$0	\$102	
PM22-0132	232 Maple Ave	Capitol Supply & Service	\$0	\$102	
PM22-0133	58 Linden Ave	Capitol Supply & Service	\$0	\$102	
PM22-0134	2142 N DUCK LAKE RD	JA Carney Plumbing Inc	\$0	\$99	
Mechanical			\$0	\$7411	66
Miscellaneou	18				
PB22-0044	2742 E Murray Ct	Ultimate Care & Maintenance	\$2800	\$88	
PB22-0045	2804 Mead	Ultimate Care & Maintenance	\$2800	\$88	
PB22-0046	2507 W Lindsay	Ultimate Care & Maintenance	\$2800	\$88	

HIGHLAND TOWNSHIP BUILDING DEPARTMENT

Permit by Category with Details

Permit.DateIssued Between 2/1/2022 12:00:00 AM AND 2/28/2022 11:59:59 PM

Permit #	Address	Applicant	Estimated Value	Permit Fee	# of Permits
PB22-0049	241 Kelly Ct	Ultimate Care & Maintenance	\$2800	\$88	
PB22-0050	2467 W Duncan	Ultimate Care & Maintenance	\$2800	\$88	
Miscellaneo	DUS		\$14000	\$440	5
Plumbing	· · · · · · · · · · · · · · · · · · ·				
PP22-0027	2817 MacDuff Ct	Mobile & Modular Homes Inc	\$0	\$77	
PP22-0028	2207 Mac Laren	Mobile & Modular Homes Inc	\$0	\$77	
PP22-0029	2255 Douglas	Mobile & Modular Homes Inc	\$0	\$77	
PP22-0030	60 Locust	Mobile & Modular Homes Inc	\$0	\$77	
PP22-0031	215 Maple Ave	Mobile & Modular Homes Inc	\$0	\$77	
PP22-0032	2321 Mac Laren	Mobile & Modular Homes Inc	\$0	\$77	
PP22-0033	2387 Douglas	Mobile & Modular Homes Inc	\$0	\$77	
PP22-0034	2295 Mead	Mobile & Modular Homes Inc	\$0	\$77	
PP22-0035	2325 Mac Laren	Mobile & Modular Homes Inc	\$0	\$77	
PP22-0036	2355 Overbrook	B & B Constructions, Inc.	\$0	\$0	
PP22-0037	2025 ROWE RD	LOBBESTAEL, ANDREW J	\$0	\$233	
PP22-0038	209 N JOHN ST	Earth Co.	\$0	\$0	
PP22-0039	292 Walnut	Mobile & Modular Homes Inc	\$0	\$77	
PP22-0040	2310 S Dundee	Mobile & Modular Homes Inc	\$0	\$77	
PP22-0041	304 Tamarack	Mobile & Modular Homes Inc	\$0	\$77	
PP22-0042	85 W Grant Ct	Mobile & Modular Homes Inc	\$0	\$77	
PP22-0043	296 Tamarack	Mobile & Modular Homes Inc	\$0	\$77	
PP22-0044	2908 W Loch Lomond	Mobile & Modular Homes Inc	\$0	\$77	
PP22-0045	1235 WIND VALLEY LN	D and B Mechanical	\$0	\$107	
PP22-0046	219 Maple Ave	Mobile & Modular Homes Inc	\$0	\$77	
PP22-0047	204 Birch	Mobile & Modular Homes Inc	\$0	\$77	
PP22-0048	287 Walnut	Mobile & Modular Homes Inc	\$0	\$77	
PP22-0049	266 Spruce	Mobile & Modular Homes Inc	\$0	\$77	
PP22-0050	257 Spruce Ave	Mobile & Modular Homes Inc	\$0	\$77	
PP22-0051	230 Maple Ave	Mobile & Modular Homes Inc	\$0	\$77	
PP22-0052	3660 Emerald Park Dr	Turning Point Companies, LLC	\$0	\$77	
PP22-0053	295 Tamarack	Mobile & Modular Homes Inc	\$0	\$77	
PP22-0054	2304 N DUCK LAKE RD	Staley's Plumbing and Heating	\$0	\$107	
PP22-0055	1562 PETTIBONE LAKE RD	Premier Plumbing, Inc	\$0	\$217	
PP22-0056	2142 N DUCK LAKE RD	JA Carney Plumbing Inc	\$0	\$573	

HIGHLAND TOWNSHIP BUILDING DEPARTMENT

Permit by Category with Details

Permit.DateIssued Between 2/1/2022 12:00:00 AM AND 2/28/2022 11:59:59 PM

Permit #	Address	2/28/2022 11:59:59 PM Applicant	Estimated Value	Permit Fee	# of Permit:
Plumbing			\$0	\$3008	30
Res. Additio	ons				
PB22-0037	516 WOODRUFF LAKE RD	M J Whelan Construction, Inc.	\$115500	\$653	
Res. Additio	ons		\$115500	\$653	
Res. Mobile					
PMH22-001	6 2817 MacDuff Ct	Mobile & Modular Homes Inc	\$0	\$200	
PMH22-001	7 2207 Mac Laren	Mobile & Modular Homes Inc	\$0	\$200	
PMH22-001	8 2255 Douglas	Mobile & Modular Homes Inc	\$0	\$200	
PMH22-0019		Mobile & Modular Homes Inc	\$0	\$200	
PMH22-002	0 215 Maple Ave	Mobile & Modular Homes Inc	\$0	\$200	
	1 2321 Mac Laren	Mobile & Modular Homes Inc	\$0	\$200	
PMH22-0022	2 2387 Douglas	Mobile & Modular Homes Inc	\$0	\$200	
PMH22-0023	3 2295 Mead	Mobile & Modular Homes Inc	\$0	\$200	
PMH22-0024	4 2325 Mac Laren	Mobile & Modular Homes Inc	\$0	\$200	
PMH22-002:	5 292 Walnut	Mobile & Modular Homes Inc	\$0	\$200	
PMH22-0026	5 2310 S Dundee	Mobile & Modular Homes Inc	\$0	\$200	
PMH22-0027	7 304 Tamarack	Mobile & Modular Homes Inc	\$0	\$200	
PMH22-0028	8 85 W Grant Ct	Mobile & Modular Homes Inc	\$0	\$200	
PMH22-0029	9 296 Tamarack	Mobile & Modular Homes Inc	\$0	\$200	
PMH22-003(2908 W Loch Lomond	Mobile & Modular Homes Inc	\$0	\$200	
PMH22-003	l 219 Maple Ave	Mobile & Modular Homes Inc	\$0	\$200	
PMH22-0032	2 204 Birch	Mobile & Modular Homes Inc	\$0	\$200	
PMH22-0033	3 287 Walnut	Mobile & Modular Homes Inc	\$0	\$200	
PMH22-0034	¹ 266 Spruce	Mobile & Modular Homes Inc	\$0	\$200	
PMH22-0035	5 257 Spruce Ave	Mobile & Modular Homes Inc	\$0	\$200	
PMH22-0036	5 230 Maple Ave	Mobile & Modular Homes Inc	\$0	\$0	
PMH22-0037	7 3660 Emerald Park Dr	Turning Point Companies, LLC	\$0	\$200	
PMH22-0038	3 295 Tamarack	Mobile & Modular Homes Inc	\$0	\$200	
Res. Mobile	Home		\$0	\$4400	23
Res. Renova	tions				
PB22-0031	445 HELEN	Mr Roof	\$18803	\$172	
PB22-0032	2474 E Duncan	Mr Roof	\$6798	\$111	
PB22-0034	2025 ROWE RD	LOBBESTAEL, ANDREW J	\$30000	\$224	

HIGHLAND TOWNSHIP BUILDING DEPARTMENT

Permit by Category with Details

Permit.DateIssued Between 2/1/2022 12:00:00 AM AND

Permit #	Address	Applicant	Estimated Value	Permit Fee	# of Permits
PB22-0035	4947 N MILFORD RD	Weathergard Window, Co., Inc.	\$6400	\$106	
PB22-0036	1015 TROON	Weathergard Window, Co., Inc.	\$6000	\$104	
PB22-0038	840 LONE TREE RD	Sharer Design Group LLC	\$112116	\$686	
PB22-0039	3432 TAGGETT LAKE DR	Renewal By Anderson LLC	\$20000	\$182	
PB22-0040	3461 HIGH KNOLL DR	TOBIN TRUSTEE, MICHAEL	\$100000	\$575	
PB22-0043	2346 HUFF PL	Majic Window Company	\$14900	\$152	
PB22-0047	1990 DEACONS WAY	Vantage Construction Co.	\$41000	\$279	
PB22-0052	3120 GRANDVIEW	Wallside Inc	\$7390	\$116	
PB22-0053	3650 KINGSWAY DR	Wallside Inc	\$1272	\$85	
PB22-0054	1089 GLENEAGLES	Wallside Inc	\$29940	\$228	
PB22-0056	2800 WHITE LAKE RD	Renewal By Anderson LLC	\$24928	\$203	
Res. Renova	tions		\$419547	\$3223	14
Shed					
PB22-0051	6039 JADA DR	Tuff Shed, Inc.	\$11000	\$144	
Shed			\$11000	\$144	1
Signs					
PS/F13-0002		Better Built Homes, LLC	\$0	\$149	
PSG22-0006	2675 S MILFORD RD Suite B	Sign Fabricators Susan M. White	\$0	\$127	
PSG22-0007	2675 S MILFORD RD Suite D	Sign Fabricators Susan M. White	\$0	\$127	
Signs			\$0	\$403	3
Swiming Poo	ls-Hot Tubs/Spas				
PB22-0033	4145 WOODCOCK WAY	SELDON, WILLIAM	\$7500	\$111	
PB22-0057	2737 STEEPLECHASE	Blue Hawaiian Pools of Michiga	\$84000	\$495	
Swiming Poo	ols-Hot Tubs/Spas		\$91500	\$606	2
Zoning Land	Use				
PLU22-0005	274 CARNOUSTIE	Cornerstone Home Lending, Inc.	\$0	\$0	
PLU22-0006	1406 Enterprise DR	LIBERTY BELL POWDER CO	\$0	\$0	
Zoning Land	Use		\$0	\$0	2
Tota	ls		\$1006852	\$30240	240

CHARTER TOWNSHIP OF HIGHLAND BALANCE SHEET FEBRUARY 28, 2022

GENERAL FUND

ASSETS

101-000-004.000	PETTY CASH		200.71
101-000-008.000	PERPETUAL FUND		1,087.10
101-000-010.000	CASH - COMBINED SAVINGS		4,276,946.30
101-000-072.000	COUNTY OF OAKLAND	(2,302.00)
101-000-075.000	HURON VALLEY SCHOOLS		19,057.22
101-000-078.000	DUE FROM STATE REVENUES		350,520.00
101-000-084.000	DUE TO/FROM WOTA		9,927.00
101-000-084.477	DUE TO/FROM CABLE TV FEES		78,863.00

TOTAL ASSETS

4,734,299.33

1,555,721.73

LIABILITIES AND EQUITY

LIABILITIES

101-000-202.000 101-000-202.001 101-000-202.002 101-000-202.003 101-000-202.005	ACCOUNTS PAYABLE BUILDING BONDS PAYABLES HEALTH REIMBURSEMENT PAYABLES ESCROW POLICE SAGINAW PIPELINE PLANNING BONDS PAYABLES	(480.96) 227,652.00 3,494.07 2,356.46 261,960.58	
101-000-222.000	OAKLAND CO. ANIMAL CONTROL	586.75	
101-000-231.000	PR W/H FICA	215.94	
101-000-339.000	UNEARNED REVENUE-FEDERAL GRANT	1,059,936.89	

TOTAL LIABILITIES

FUND EQUITY

101-000-390.000	FUND BALANCE REVENUE OVER EXPENDITURES - YTD	2,689,875.10 488,702.50	
	TOTAL FUND EQUITY	-	3,178,577.60
	TOTAL LIABILITIES AND EQUITY		4,734,299.33

		ORIGINAL BUDGET	AMENDED BUDGET	YTD ACTUAL	CUR MONTH	VARIANCE	% OF BUDGET
	REVENUE						
101-000-402.000	CURRENT PROPERTY TAX	527,155.00	527,155.00	501,768.19	165,684.08	25,386.81	95.18
101-000-404.000	SALES TAX	1,800,000.00	1,800,000.00	350,520.00	350,520.00	1,449,480.00	19.47
101-000-412.000	DELINQUENT P. PROPERTY TAX	.00	.00	388.92	269.14	(388.92)	.00
101-000-423.000	MOBILE HOME TAXES	5,000.00	5,000.00	1,141.50	579.00	3,858.50	22.83
101-000-477.000	CABLE TV FRANCHISE FEES	300,000.00	300,000.00	78,862.96	78,862.96	221,137.04	26.29
101-000-478.000	DOG LICENSES	1,500.00	1,500.00	330.00	148.00	1,170.00	22.00
101-000-490.000	OTHER LIC. & PERMIT	5,000.00	5,000.00	822.00	441.00	4,178.00	16.44
101-000-491.000	BUILDING PERMITS	200,000.00	200,000.00	23,512.30	10,120.00	176,487.70	11.76
101-000-491.001	HEATING PERMITS	38,000.00	38,000.00	13,443.00	6,528.00	24,557.00	35.38
101-000-491.002	PLUMBING PERMITS	22,000.00	22,000.00	4,291.00	2,357.00	17,709.00	19.50
101-000-491.003	ELECTRICAL PERMITS	45,000.00	45,000.00	13,782.40	6,565.40	31,217.60	30.63
101-000-522.003	SOC SERV: C D B G REVENUE	50,000.00	50,000.00	.00	.00	50,000.00	.00
101-000-528.001	ARPA FEDERAL GRANT REVENUE	.00	52,000.00	.00	.00	52,000.00	.00
101-000-584.005	METRO AUTHORITY	12,000.00	12,000.00	.00	.00	12,000.00	.00
101-000-584.013	LOCAL COMMUNITY STABILIZ. AUTH	15,000.00	15,000.00	7,421.88	7,421.88	7,578.12	49.48
101-000-607.002	CONTRACTORS REGISTRATIONS	3,000.00	3,000.00	685.00	255.00	2,315.00	22.83
101-000-607.019	SUMMER TAX COLLECTION FEE	45,000.00	45,000.00	.00	.00	45,000.00	.00
101-000-607.022	ENHANCE ACCESS FEES	3,000.00	3,000.00	1,045.37	1,045.37	1,954.63	34.85
101-000-607.034	ADMINISTRATION FEES	42,000.00	42,000.00	.00	.00	42,000.00	.00
101-000-608.025	DISTRICT COURT MONIES	50,000.00	50,000.00	7,575.50	4,122.03	42,424.50	15.15
101-000-628.015	ZONING BD. OF APPEALS	7,000.00	7,000.00	825.00	550.00	6,175.00	11.79
101-000-628.016	SITE PL. REVIEW, OTHERS	6,000.00	6,000.00	3,200.00	3,000.00	2,800.00	53.33
101-000-642.000	SALE OF CEMETERY LOTS	5,000.00	5,000.00	2,200.00	1,200.00	2,800.00	44.00
101-000-651.007	ACTIVITY CENTER REVENUES	3,000.00	3,000.00	175.00	.00	2,825.00	5.83
101-000-665.000	INTEREST EARNINGS	10,000.00	10,000.00	419.01	182.44	9,580.99	4.19
101-000-667.010	ACTIVITY CTR ANNEX UTILITIES	5,000.00	5,000.00	1,579.40	1,496.40	3,420.60	31.59
101-000-667.035	POLICE LEASE PAYMENTS	28,000.00	28,000.00	4,666.66	2,333.33	23,333.34	16.67
101-000-676.018	ELECTION REIMBURSEMENT	.00	.00	26,287.72	26,287.72	(26,287.72)	.00
101-000-676.029	ORDINANCE VIOLATION REIMBURSE	2,000.00	2,000.00	.00	.00	2,000.00	.00
101-000-676.030	SNOW REMOVAL REIMBURSEMENT	6,000.00	6,000.00	.00	.00	6,000.00	.00
101-000-677.031	MISCELLANEOUS	10,000.00	10,000.00	2,167.16	957.74	7,832.84	21.67
	REVENUE	3,245,655.00	3,297,655.00	1,047,109.97	670,926.49	2,250,545.03	31.75
	TOTAL FUND REVENUE	3,245,655.00	3,297,655.00	1,047,109.97	670,926.49	2,250,545.03	31.75

		ORIGINAL BUDGET	AMENDED BUDGET	YTD ACTUAL	CUR MONTH	VARIANCE	% OF BUDGET
	LEGISLATIVE						
101-102-702.000	LEGISLATIVE: SALARIES	24,664.00	24,664.00	3,794.40	948.60	20,869.60	15.38
101-102-820.000	LEGISLATIVE: DUES/ED/TRAVEL	6,000.00	6,000.00	199.00	199.00	5,801.00	3.32
	TOTAL LEGISLATIVE	30,664.00	30,664.00	3,993.40	1,147.60	26,670.60	13.02
	SUPERVISOR						
101-171-702.000	SUP DEPT: SALARIES	80,370.00	80,370.00	12,364.72	3,091.18	68,005.28	15.38
101-171-703.001	SUP DEPT: CLERICAL WAGE F-T	49,725.00	49,725.00	6,024.38	2,135.63	43,700.62	12.12
101-171-704.002	SUP DEPT: FLOATER WAGE P-T	13,326.00	13,326.00	2,027.53	487.07	11,298.47	15.21
101-171-704.003	SUP DEPT: FLOATER (2) WAGE P-T	19,890.00	19,890.00	731.25	731.25	19,158.75	3.68
101-171-704.005	SUP DEPT: MAINT WAGE P-T	30,294.00	30,294.00	4,698.55	1,225.49	25,595.45	15.51
101-171-704.006	SUP DEPT: MAINTENANCE WAGE P-T	.00	.00	601.68	151.16	(601.68)	.00
101-171-820.000	SUP DEPT: DUES/ED/TRAVEL	2,500.00	2,500.00	125.00	.00	2,375.00	5.00
	TOTAL SUPERVISOR	196,105.00	196,105.00	26,573.11	7,821.78	169,531.89	13.55
	ACCOUNTING						
101-191-703.000	ACCTG: BOOKKEEPER WAGE F-T	55,692.00	55,692.00	8,625.96	2,142.00	47,066.04	15.49
101-191-704.001	ACCTG: P-T ASSISTANT	21,322.00	21,322.00	3,264.96	820.32	18,057.04	15.31
101-191-820.000	ACCTG: DUES/ED/TRAVEL	3,000.00	3,000.00	.00	.00	3,000.00	.00
	TOTAL ACCOUNTING	80,014.00	80,014.00	11,890.92	2,962.32	68,123.08	14.86
	CLERK						
101-215-702.002	CLERK: SALARIES	76,352.00	76,352.00	11,746.48	2,936.62	64,605.52	15.38
101-215-703.001	CLERK: DEPUTY WAGE F-T	59,670.00	59,670.00	8,676.00	1,836.00	50,994.00	14.54
101-215-703.005	CLERK: CLERICAL WAGE F-T	40,148.00	40,148.00	6,147.04	1,544.26	34,000.96	15.31
101-215-720.000	CLERK: RECORDING SECTY	1,800.00	1,800.00	.00	.00	1,800.00	.00
101-215-721.007	CLERK: ELECTION INSPECTORS	35,000.00	35,000.00	.00	.00	35,000.00	.00
101-215-730.000	CLERK: ELECTION EXPENSES SUPP	50,000.00	50,000.00	.00	.00	50,000.00	.00
101-215-820.000	CLERK: DUES/ED/TRAVEL	4,000.00	4,000.00	1,785.50	410.00	2,214.50	44.64
101-215-825.004	CLERK: CERTIFICATION	3,000.00	3,000.00	.00	.00	3,000.00	.00
101-215-935.000	CLERK: VOTING EQUIP MAINT	7,050.00	7,050.00	.00	.00	7,050.00	.00
	TOTAL CLERK	277,020.00	277,020.00	28,355.02	6,726.88	248,664.98	10.24
	TREASURER						
101-253-702.001	TREAS: SALARIES	76,352.00	76,352.00	11,746.48	2,936.62	64,605.52	15.38
101-253-703.000	TREAS: DEPUTY WAGE F-T	61,659.00	61,659.00	9,517.00	2,371.50	52,142.00	15.43
101-253-703.003	TREAS: CLERICAL WAGE F-T	41,810.00	41,810.00	6,400.50	1,608.00	35,409.50	15.31
101-253-705.004	TREAS: PART-TIME SEASONAL	8,000.00	8,000.00	.00	.00	8,000.00	.00
101-253-820.000	TREAS: DUES/ED/TRAVEL	4,000.00	4,000.00	664.00	.00	3,336.00	16.60
101-253-825.002	TREAS: CERTIFICATION	2,500.00	2,500.00	.00	.00	2,500.00	.00

		ORIGINAL BUDGET	AMENDED BUDGET	YTD ACTUAL	CUR MONTH	VARIANCE	% OF BUDGET
	ASSESSOR						
101-257-703.001	ASSESSING: CLERICAL WAGE F-T	.00	.00	1,312.50	.00	(1,312.50)	.00
101-257-720.000	ASSESSING: CONTRACTUAL SVCS	125,000.00	125,000.00	33,669.20	20,225.82	91,330.80	26.94
101-257-720.001	ASSESSING: TAX BD OF REVIEW	1,500.00	1,500.00	.00	.00	1,500.00	.00
101-257-820.000	ASSESSING: DUES/ED/TRAVEL	600.00	600.00	.00	.00	600.00	.00
	TOTAL ASSESSOR	127,100.00	127,100.00	34,981.70	20,225.82	92,118.30	27.52
	GENERAL GOVERNMENT						
101-261-728.000	GEN GOV: OFFICE SUPPLIES	11,000.00	11,000.00	1,483.12	1,333.47	9,516.88	13.48
101-261-735.000	GEN GOV: POSTAGE	8,000.00	8,000.00	.00	.00	8,000.00	.00
101-261-760.002	ARPA FEDERAL GRANT EXPENSE	.00	52,000.00	25,000.00	25,000.00	27,000.00	48.08
101-261-801.001	GEN GOV: PROF SERVICES	55,000.00	55,000.00	800.00	800.00	54,200.00	1.45
101-261-803.000	GEN GOV: SNOWPLOW SERV	37,800.00	37,800.00	.00	.00	37,800.00	.00
101-261-804.000	GEN GOV: LEGAL SERVICES	75,000.00	75,000.00	4,151.25	4,151.25	70,848.75	5.54
101-261-805.000	GEN GOV: AUDITING	70,000.00	70,000.00	.00	.00	70,000.00	.00
101-261-810.000	GEN GOV: COURT WITNESS FEES	500.00	500.00	.00	.00	500.00	.00
101-261-813.000	GEN GOV: STORM WATER PERMIT	800.00	800.00	500.00	500.00	300.00	62.50
101-261-813.001	GEN GOV: WOTA	185,000.00	185,000.00	185,000.00	185,000.00	.00	100.00
101-261-821.000	GEN GOV: MEMBER FEES	13,000.00	13,000.00	2,922.95	208.95	10,077.05	22.48
101-261-822.000	GEN GOV: BANK FEES	5,000.00	5,000.00	5,853.87	.00	(853.87)	117.08
101-261-830.000	GEN GOV: GEN INSURANCE	68,000.00	68,000.00	3,407.00	(19,998.00)	64,593.00	5.01
101-261-850.000	GEN GOV: FIBER-OTHER COMMUNIC	13,000.00	13,000.00	1,646.00	823.00	11,354.00	12.66
101-261-850.001	GEN GOV: PHONE SERVICE	6,500.00	6,500.00	741.23	376.57	5,758.77	11.40
101-261-850.002	GEN GOV: WEBSITE	2,000.00	2,000.00	600.00	.00	1,400.00	30.00
101-261-900.000	GEN GOV: TAX BILL PRINTING	10,000.00	10,000.00	.00	.00	10,000.00	.00
101-261-900.001	GEN GOV: ADVERTISING	20,000.00	20,000.00	932.35	932.35	19,067.65	4.66
101-261-900.002	GEN GOV: PRINTING	4,500.00	4,500.00	175.32	.00	4,324.68	3.90
101-261-920.000	GEN GOV: UTILITIES	60,000.00	60,000.00	7,114.46	6,291.63	52,885.54	11.86
101-261-936.000	GEN GOV: TOWNSHIP MAINTENANCE	30,000.00	30,000.00	1,142.01	447.66	28,857.99	3.81
101-261-937.000	GEN GOV: VEHICLE OP MAINT	4,000.00	4,000.00	825.93	825.93	3,174.07	20.65
101-261-938.000	GEN GOV: EQ/SW MAINT CONTRACT	50,000.00	50,000.00	9,321.37	2,874.70	40,678.63	18.64
101-261-955.000	GEN GOV: MISCELLANEOUS	10,000.00	10,000.00	244.11	75.40	9,755.89	2.44
101-261-959.000	GEN GOV: METRO AUTHORITY EXP	26,000.00	26,000.00	9.32	9.32	25,990.68	.04
101-261-971.000	GEN GOV: EQUIP CAP OUTLAY	15,000.00	15,000.00	.00	.00	15,000.00	.00
101-261-971.001	GEN GOV: COMP CAP OUTLAY	10,000.00	10,000.00	.00	.00	10,000.00	.00
101-261-971.003	GEN GOV: COMPUTER SOFTWARE	8,000.00	8,000.00	161.58	161.58	7,838.42	2.02
	TOTAL GENERAL GOVERNMENT	798,100.00	850,100.00	252,031.87	209,813.81	598,068.13	29.65

		ORIGINAL BUDGET	AMENDED BUDGET	YTD ACTUAL	CUR MONTH	VARIANCE	% OF BUDGET
	GENERAL GOVERNMENT PERSONNE						
101-279-710.000	GGP: EMPLR PAYROLL TAX	85,000.00	85,000.00	13,621.69	3,677.45	71,378.31	16.03
101-279-711.000	GGP: DEFINED CONTRIBUTION PLAN	110,000.00	110,000.00	42.59	42.59	109,957.41	.04
101-279-712.000	GGP:HEALTH/DENTAL/LIFE/DIS INS	160,000.00	160,000.00	34,493.61	12,086.59	125,506.39	21.56
101-279-714.004	GGP: MERIT INCREASES	10,000.00	10,000.00	.00	.00	10,000.00	.00
101-279-715.000	GGP: CASH IN LIEU BENEF BUYOUT	55,000.00	55,000.00	10,150.17	5,723.90	44,849.83	18.45
101-279-716.002	GGP: TUITION REIMB	3,000.00	3,000.00	.00	.00	3,000.00	.00
101-279-717.002	GGP: BCN HEALTH REIMBURSEMEN	45,000.00	45,000.00	2,465.10	1,507.75	42,534.90	5.48
101-279-718.001	GGP: PTO CASH PAYOUT	18,000.00	18,000.00	.00	.00	18,000.00	.00
	TOTAL GENERAL GOVERNMENT PER	486,000.00	486,000.00	60,773.16	23,038.28	425,226.84	12.50
	BUILDING						
101-371-703.000	BLDG: INSPECTOR WAGE F-T	62,690.00	62,690.00	9,597.78	2,411.26	53,092.22	15.31
101-371-703.001	BLDG: CLERICAL WAGE 1 F-T	38,095.00	38,095.00	5,832.76	1,465.50	32,262.24	15.31
101-371-703.002	BLDG: CLERICAL WAGE 2 F-T	36,040.00	36,040.00	5,517.00	1,386.00	30,523.00	15.31
101-371-705.000	BLDG: PART-TIME SEASONAL	8,000.00	8,000.00	.00	.00	8,000.00	.00
101-371-735.000	BLDG: POSTAGE	500.00	500.00	.00	.00	500.00	.00
101-371-801.000	BLDG: INSP/ELEC/PLUMB/HTG	110,000.00	110,000.00	15,449.18	11,475.60	94,550.82	14.04
101-371-801.001	BLDG: SEWER TAP INSP	500.00	500.00	.00	.00	500.00	.00
101-371-820.000	BLDG: DUES/ED/TRAVEL	2,500.00	2,500.00	.00	.00	2,500.00	.00
	TOTAL BUILDING	258,325.00	258,325.00	36,396.72	16,738.36	221,928.28	14.09
	CEMETERY						
101-567-935.000	CEMETERY: SEXTON	45,825.00	45,825.00	7,070.00	3,535.00	38,755.00	15.43
101-567-935.001	CEMETERY: MAINTENANCE	5,000.00	5,000.00	171.52	.00	4,828.48	3.43
	TOTAL CEMETERY	50,825.00	50,825.00	7,241.52	3,535.00	43,583.48	14.25
	SOCIAL SERVICES						
101-670-705.000	SOC SERV: CROSSING GUARDS	15,000.00	15,000.00	2,025.00	600.00	12,975.00	13.50
101-670-880.000	SOC SERV: COMMUNITY PROMOTION	8,500.00	8,500.00	.00	.00	8,500.00	.00
101-670-881.000	SOC SERV: YOUTH PROMOTION	8,500.00	8,500.00	.00	.00	8,500.00	.00
101-670-882.000	SOC SERV: DECOR-XMAS LIGHTS	2,500.00	2,500.00	415.00	.00	2,085.00	16.60
101-670-967.005	SOC SERV: CDBG EXPENSES	50,000.00	50,000.00	.00	.00	50,000.00	.00
	TOTAL SOCIAL SERVICES	84,500.00	84,500.00	2,440.00	600.00	82,060.00	2.89

		ORIGINAL BUDGET	AMENDED BUDGET	YTD ACTUAL	CUR MONTH	VARIANCE	% OF BUDGET
	SENIOR CENTER						
101-672-703.000	ACTIVITY CTR: DIR. WAGE F-T	46,741.00	46,741.00	7,155.77	1,797.75	39,585.23	15.31
101-672-703.001	ACT CTR: COORDINATOR WAGE F-T	.00	32,175.00	3,712.50	1,237.50	28,462.50	11.54
101-672-704.001	ACT CTR: COORDINATOR WAGE P-T	32,175.00	.00	750.00	.00	(750.00)	.00
101-672-704.002	ACT CTR:COMMUNICATION WAGE P-	23,072.00	23,072.00	3,502.20	887.40	19,569.80	15.18
101-672-704.003	ACT CTR: CLERICAL WAGE P-T	19,890.00	19,890.00	.00	.00	19,890.00	.00
101-672-704.006	ACTIVITY CTR: SECURITY P-T	4,000.00	4,000.00	.00	.00	4,000.00	.00
101-672-704.007	ACTIVITY CTR: MAINTEN WAGE P-T	11,934.00	11,934.00	1,712.52	430.24	10,221.48	14.35
101-672-728.000	ACTIVITY CTR: OFFICE SUPPLIES	2,500.00	2,500.00	.00	.00	2,500.00	.00
101-672-729.000	ACTIVITY CTR: OPER. SUPPLIES	6,000.00	6,000.00	226.29	226.29	5,773.71	3.77
101-672-735.000	ACTIVITY CTR: POSTAGE	2,500.00	2,500.00	.00	.00	2,500.00	.00
101-672-820.000	ACTIVITY CTR: DUES/ED/TRAVEL	1,200.00	1,200.00	75.00	.00	1,125.00	6.25
101-672-850.000	ACTIVITY CTR: PHONE SERVICE	1,500.00	1,500.00	70.36	71.66	1,429.64	4.69
101-672-850.001	ACTIVITY CTR: INTERNET SERVICE	2,500.00	2,500.00	457.91	226.55	2,042.09	18.32
101-672-850.002	ANNEX: INTERNET SERVICE	2,000.00	2,000.00	683.76	341.88	1,316.24	34.19
101-672-900.000	ACTIVITY CTR: ADVERT./PRINTING	6,500.00	6,500.00	.00	.00	6,500.00	.00
101-672-920.000	ACTIVITY CTR: UTILITIES	9,000.00	9,000.00	1,879.76	1,678.32	7,120.24	20.89
101-672-920.002	ANNEX: UTILITIES	6,000.00	6,000.00	1,208.03	882.74	4,791.97	20.13
101-672-936.000	ACTIVITY CTR: BUILDING MAINT	.00	.00	471.86	459.28	(471.86)	.00
101-672-936.002	ANNEX: BUILDING MAINT	5,000.00	5,000.00	1,388.18	913.99	3,611.82	27.76
101-672-938.000	ACTIVITY CTR: OFF. EQUIP MAINT	2,500.00	2,500.00	.00	.00	2,500.00	.00
101-672-940.000	ACTIVITY CTR: RENT EXPENSE	16,500.00	16,500.00	3,000.00	1,500.00	13,500.00	18.18
	TOTAL SENIOR CENTER	201,512.00	201,512.00	26,294.14	10,653.60	175,217.86	13.05
	PLANNING & ORDINANCE						
101-701-703.001	PLNG: DIR.PLAN & DEV. WAGE F-T	76,770.00	76,770.00	11,891.06	3,031.49	64,878.94	15.49
101-701-703.003	PLNG: CLERICAL WAGE F-T	.00	36,300.00	.00	.00	36,300.00	.00
101-701-703.004	OE: ZONING ADMIN. WAGE F-T	52,030.00	52,030.00	7,965.00	2,001.00	44,065.00	15.31
101-701-703.005	OE: ORDINANCE OFFICER WAGE F-T	24,440.00	24,440.00	3,761.57	946.69	20,678.43	15.39
101-701-801.000	PLNG: CONSULTANT PROF.	110,000.00	73,700.00	4,320.00	4,320.00	69,380.00	5.86
101-701-820.000	PLNG: DUES/ED/TRAVEL	1,500.00	1,500.00	1,027.00	50.00	473.00	68.47
101-701-825.002	PLNG: CERTIFICATION	1,500.00	1,500.00	.00	.00	1,500.00	.00
101-701-935.000	OE: VIOLATION CORRECTIONS	5,000.00	5,000.00	.00	.00	5,000.00	.00
	TOTAL PLANNING & ORDINANCE	271,240.00	271,240.00	28,964.63	10,349.18	242,275.37	10.68
	ZONING BOARD OF APPEALS (ZBA)						
101-702-720.000	ZBA: MEETING PAY	8,880.00	8,880.00	690.00	.00	8,190.00	7.77
101-702-720.001	ZBA: RECORDING SECRETARY	2,400.00	2,400.00	45.00	.00	2,355.00	1.88
101-702-801.000	ZBA: PROFESSIONAL SERVICES	500.00	500.00	.00	.00	500.00	.00
101-702-820.000	ZBA: DUES/ED/TRAVEL	1,000.00	1,000.00	.00	.00	1,000.00	.00
101-702-900.000	ZBA: ADVERTISING	4,500.00	4,500.00	354.90	354.90	4,145.10	7.89
	TOTAL ZONING BOARD OF APPEALS	17,280.00	17,280.00	1,089.90	354.90	16,190.10	6.31

		ORIGINAL BUDGET	AMENDED BUDGET	YTD ACTUAL	CUR MONTH	VARIANCE	% OF BUDGET
	PLANNING COMMISSION						
101-703-720.000	PLNG COMM: RECORDING SECTY	2,400.00	2,400.00	.00	.00	2,400.00	.00
101-703-720.001	PLNG COMM: COMMISSION	11,400.00	11,400.00	488.75	.00	10,911.25	4.29
101-703-720.002	PLNG COMM: SUB-COMMITTEE	750.00	750.00	.00	.00	750.00	.00
101-703-801.000	PLNG COMM: MASTER PLAN PROF.	30,000.00	30,000.00	.00	.00	30,000.00	.00
101-703-801.001	PLNG COMM: ORDINANCE REVISION	5,000.00	5,000.00	.00	.00	5,000.00	.00
101-703-820.000	PLNG COMM: DUES/ED/TRAVEL	2,000.00	2,000.00	.00	.00	2,000.00	.00
101-703-900.000	PLNG COMM: ADVERTISING/PRTG	3,500.00	3,500.00	1,146.60	1,146.60	2,353.40	32.76
	TOTAL PLANNING COMMISSION	55,050.00	55,050.00	1,635.35	1,146.60	53,414.65	2.97
	PARKS						
101-751-729.000	PARKS: HIGHLAND STATION	2,500.00	2,500.00	.00	.00	2,500.00	.00
101-751-729.001	PARKS: VETERAN'S PARK	2,500.00	2,500.00	594.70	594.70	1,905.30	23.79
101-751-729.002	PARKS: HICKORY RIDGE	3,000.00	3,000.00	.00	.00	3,000.00	.00
101-751-729.003	PARKS: DUCK LAKE PINES	3,000.00	3,000.00	.00	.00	3,000.00	.00
101-751-801.006	PARKS: FIREWORKS	12,000.00	12,000.00	5,500.00	.00	6,500.00	45.83
101-751-920.000	PARKS: UTILITIES	5,000.00	5,000.00	713.35	96.13	4,286.65	14.27
101-751-935.000	PARKS: MAINTENANCE	20,000.00	20,000.00	610.00	305.00	19,390.00	3.05
	TOTAL PARKS	48,000.00	48,000.00	7,418.05	995.83	40,581.95	15.45
	TOTAL FUND EXPENDITURES	3,176,056.00	3,228,056.00	558,407.47	323,026.08	2,669,648.53	17.30
	NET REVENUE OVER EXPENDITURES	69,599.00	69,599.00	488,702.50	347,900.41	419,103.50	

CHARTER TOWNSHIP OF HIGHLAND BALANCE SHEET FEBRUARY 28, 2022

ROAD FUND

	ASSETS HAULING ROUTE SAVINGS ACCT. CASH - COMBINED SAVINGS	550,596.95 31,927.00	
	TOTAL ASSETS	=	582,523.95
	LIABILITIES AND EQUITY		
	LIABILITIES		
203-000-202.001	HAULING ROUTE PAYABLE	4,204.33	
	TOTAL LIABILITIES		4,204.33
	FUND EQUITY		
	FUND BALANCE RESTRICTED FUND BALANCE REVENUE OVER EXPENDITURES - YTD	86,972.31 491,344.23 3.08	
	TOTAL FUND EQUITY	-	578,319.62
	TOTAL LIABILITIES AND EQUITY	=	582,523.95

ROAD FUND

		ORIGINAL BUDGET	AMENDED BUDGET	YTD ACTUAL	CUR MONTH	VARIANCE	% OF BUDGET
	REVENUE						
203-000-604.000	HAUL ROUTE REVENUE	55,000.00	55,000.00	.00	.00	55,000.00	.00
203-000-665.000	INTEREST EARNINGS	1,500.00	1,500.00	3.08	1.78	1,496.92	.21
203-000-699.401	TRANSFER IN FROM CAPITAL IMP.	100,000.00	100,000.00	.00	.00	100,000.00	.00
	REVENUE	156,500.00	156,500.00	3.08	1.78	156,496.92	.00
	TOTAL FUND REVENUE	156,500.00	156,500.00	3.08	1.78	156,496.92	.00
	ROAD						
203-596-967.000	DUST CONTROL	60,000.00	60,000.00	.00	.00	60,000.00	.00
203-596-967.001	TRI PARTY PROGRAM	40,000.00	40,000.00	.00	.00	40,000.00	.00
	TOTAL ROAD	100,000.00	100,000.00	.00	.00	100,000.00	.00
	TOTAL FUND EXPENDITURES	100,000.00	100,000.00	.00	.00	100,000.00	.00
	NET REVENUE OVER EXPENDITURES	56,500.00	56,500.00	3.08	1.78	(56,496.92)	

CHARTER TOWNSHIP OF HIGHLAND BALANCE SHEET FEBRUARY 28, 2022

	ASSETS				
206-000-010.000	CASH - COMBINED SAVINGS		2,282,914.17		
	TOTAL ASSETS				2,282,914.17
	LIABILITIES AND EQUITY				
	LIABILITIES				
206-000-202.000	ACCOUNTS PAYABLE	(974.86)		
	TOTAL LIABILITIES			(974.86)
	FUND EQUITY				
206-000-390.000			1,342,861.86		
	REVENUE OVER EXPENDITURES - YTD		941,027.17		
	TOTAL FUND EQUITY				2,283,889.03
	TOTAL LIABILITIES AND EQUITY				2,282,914.17

		ORIGINAL BUDGET	AMENDED BUDGET	YTD ACTUAL		VARIANCE	% OF BUDGET
	REVENUE						
206-000-402.000	CURRENT PROPERTY TAX	1,184,694.00	1,184,694.00	1,126,020.19	372,354.80	58,673.81	95.05
206-000-604.000	COST RECOVERY	.00	.00	289.66	289.66	(289.66)	.00
206-000-627.000	RENTAL INSPECTIONS	15,000.00	15,000.00	1,350.00	750.00	13,650.00	9.00
206-000-638.000	EMS TRANSPORT	350,000.00	350,000.00	58,693.45	29,293.09	291,306.55	16.77
206-000-665.000	INTEREST ON INVESTMENTS	15,000.00	15,000.00	468.64	228.98	14,531.36	3.12
206-000-677.000	MISCELLANEOUS	.00	.00	383.00	5.00	(383.00)	.00
206-000-692.000	APPROPRIATION FUND BAL.	47,225.00	47,225.00	.00	.00	47,225.00	.00
	REVENUE	1,611,919.00	1,611,919.00	1,187,204.94	402,921.53	424,714.06	73.65
	TOTAL FUND REVENUE	1,611,919.00	1,611,919.00	1,187,204.94	402,921.53	424,714.06	73.65

		ORIGINAL BUDGET	AMENDED BUDGET	YTD ACTUAL	CUR MONTH	VARIANCE	% OF BUDGET
	FIRE						
206-336-702.012	FIRE: CHIEF'S COMPENSATION	75,994.08	75,994.08	11,805.96	2,951.49	64,188.12	15.54
206-336-703.000	FIRE: F-T WAGE OFFICER N.G.	65,573.55	65,573.55	9,999.47	2,522.05	55,574.08	15.25
206-336-703.001	FIRE:F-T WAGE OFFICER D.K.	63,934.50	63,934.50	10,016.92	2,459.00	53,917.58	15.67
206-336-703.002	FIRE: F-T WAGE OFFICER G.B.	65,573.55	65,573.55	10,678.24	2,522.05	54,895.31	16.28
206-336-703.003	FIRE: F-T WAGE MEDIC C.S.	55,141.80	55,141.80	8,405.62	2,120.82	46,736.18	15.24
206-336-703.004	FIRE:F-T WAGE MEDIC M.B.	55,141.80	55,141.80	8,600.95	2,120.82	46,540.85	15.60
206-336-703.005	FIRE:F-T WAGE MEDIC A.G.	55,141.80	55,141.80	8,328.34	2,120.82	46,813.46	15.10
206-336-703.013	FIRE: MARSHAL COMPENSATION	29,238.30	29,238.30	4,552.96	1,157.06	24,685.34	15.57
206-336-704.001	FIRE: P-T WAGE CLERICAL QA/QI	.00	2,400.00	398.32	167.20	2,001.68	16.60
206-336-704.006	FIRE: P-T WAGE CLERICAL	16,230.24	16,230.24	2,485.21	624.41	13,745.03	15.31
206-336-706.008	FIRE: FIREFIGHTERS PAYROLL	400,000.00	397,600.00	74,243.87	17,060.05	323,356.13	18.67
206-336-707.007	FIRE: F-T OVERTIME	35,000.00	35,000.00	7,633.48	1,813.26	27,366.52	21.81
206-336-709.001	FIRE: CLOTHING ALLOWANCE	3,500.00	3,500.00	3,500.00	.00	.00	100.00
206-336-709.002	FIRE: FOOD ALLOWANCE	3,500.00	3,500.00	.00	.00	3,500.00	.00
206-336-709.003	FIRE: HOLIDAY ALLOWANCE	15,252.22	15,252.22	.00	.00	15,252.22	.00
206-336-710.000	FIRE: EMPLOYER PAYROLL TAX	71,850.47	71,850.47	11,640.84	2,763.76	60,209.63	16.20
206-336-711.000	FIRE: DEFINED CONTRIBUTION POC	12,750.00	12,750.00	.00	.00	12,750.00	.00
206-336-711.001	FIRE: DEFINED CONTRIBUTION F-T	24,098.48	24,098.48	.00	.00	24,098.48	.00
206-336-712.001	FIRE:HEALTH/DENTAL/LIFE/DISINS	60,000.00	60,000.00	15,615.63	6,189.34	44,384.37	26.03
206-336-713.000	FIRE: FIREFIGHTERS MEDICAL	16,500.00	16,500.00	.00	.00	16,500.00	.00
206-336-714.000	FIRE: DISASTER RECOVERY	5,000.00	5,000.00	.00	.00	5,000.00	.00
206-336-715.000	FIRE:CASH IN LIEU BENEF BUYOUT	12,000.00	12,000.00	1,795.23	1,044.57	10,204.77	14.96
206-336-717.000	FIRE: BCN HEALTH REIMBURSEMEN	15,000.00	15,000.00	6,106.13	5,350.80	8,893.87	40.71
206-336-719.000	FIRE: POST PLAN	10,500.00	10,500.00	.00	.00	10,500.00	.00
206-336-722.009	FIRE: PARAMEDIC TRAINING	9,998.00	9,998.00	.00	.00	9,998.00	.00
206-336-722.010	FIRE: INSTRUCTOR TRAINING	3,500.00	3,500.00	1,175.00	1,100.00	2,325.00	33.57
206-336-727.000	FIRE: SUPPLIES	9,000.00	9,000.00	871.63	659.15	8,128.37	9.68
206-336-731.000	FIRE: MEDICAL SUPPLIES	20,000.00	20,000.00	2,165.08	1,198.04	17,834.92	10.83
206-336-732.000	FIRE: UNIFORMS	30,000.00	30,000.00	341.94	149.97	29,658.06	1.14
206-336-750.000	FIRE: VEHICLE GAS/OIL	30,000.00	30,000.00	3,215.43	3,215.43	26,784.57	10.72
206-336-804.000	FIRE: LEGAL SERVICES	5,000.00	5,000.00	175.00	175.00	4,825.00	3.50
206-336-806.001	FIRE: COMPUTERS/SOFTWARE	5,000.00	5,000.00	895.80	415.80	4,104.20	17.92
206-336-809.000	FIRE: SOFTWARE MAINTENANCE	15,000.00	15,000.00	.00	.00	15,000.00	.00
206-336-820.000	FIRE: DUES & EDUCATION	20,000.00	20,000.00	6,840.00	3,250.00	13,160.00	34.20
206-336-830.000	FIRE: INSURANCE/BONDS	100,000.00	100,000.00	19,780.00	(2,440.00)	80,220.00	19.78
206-336-851.000	FIRE: RADIO COMMUNICATIONS	50,000.00	50,000.00	59.84	.00	49,940.16	.12
206-336-890.000	FIRE: PUBLIC EDUCATION	5,000.00	5,000.00	180.00	.00	4,820.00	3.60
206-336-920.000	FIRE: PUBLIC UTILITIES	40,000.00	40,000.00	9,464.21	5,904.42	30,535.79	23.66
206-336-930.000	FIRE: VEHICLE REPAIR	50,000.00	50,000.00	2,162.02	2,093.03	47,837.98	4.32
206-336-936.000	FIRE: BLDG MAINT/REPAIR	20,000.00	20,000.00	2,414.87	2,158.95	17,585.13	12.07
206-336-937.000	FIRE: EQUIP MAINT	17,500.00	17,500.00	629.78	527.37	16,870.22	3.60
206-336-955.000	FIRE: MISC EXPENSE	7,500.00	7,500.00	.00	.00	7,500.00	.00
206-336-967.000	FIRE: NEW PROJECTS	7,500.00	7,500.00	.00	.00	7,500.00	.00
	TOTAL FIRE	1,611,918.79	1,611,918.79	246,177.77	71,394.66	1,365,741.02	15.27
	TOTAL FUND EXPENDITURES	1,611,918.79	1,611,918.79	246,177.77	71,394.66	1,365,741.02	15.27

	ORIGINAL	AMENDED		% OF		
			YTD ACTUAL	CUR MONTH	VARIANCE	
NET REVENUE OVER EXPENDITURES	.21	.21	941,027.17	331,526.87	941,026.96	

POLICE FUND

ASSETS

207-000-004.000	PETTY CASH
207-000-010.000	CASH - COMBINED SAVINGS

TOTAL ASSETS

LIABILITIES AND EQUITY

FUND EQUITY

207-000-390.00	0 FUND BALANCE REVENUE OVER EXPENDITURES - YTD	2,003,629.22 2,625,083.23		
	TOTAL FUND EQUITY		4,6	

TOTAL LIABILITIES AND EQUITY

4,628,712.45

4,628,662.45

_

50.00

,628,712.45

4,628,712.45

POLICE FUND

			BUDGET	YTD ACTUAL	CUR MONTH	VARIANCE	BUDGET
	REVENUE						
207-000-402.000	CURRENT PROPERTY TAX	2,938,277.23	2,938,277.23	2,791,700.55	923,526.67	146,576.68	95.01
207-000-479.000	RETURNABLE LIQUOR LICENSE FEE	10,000.00	10,000.00	.00	.00	10,000.00	.00
207-000-582.000	MINI CONTRACT	12,000.00	12,000.00	.00	.00	12,000.00	.00
207-000-582.001	SCHOOL PARTICIPATION	111,300.00	111,300.00	.00	.00	111,300.00	.00
207-000-582.002	AMERICAN AG. CONTRACT	162,000.00	162,000.00	13,500.00	.00	148,500.00	8.33
207-000-659.001	RESTITUTION	.00	.00	90.47	90.47	(90.47)	.00
207-000-665.000	INTEREST EARNINGS	15,000.00	15,000.00	859.89	410.55	14,140.11	5.73
207-000-692.000	APPROPRIATION FUND BAL.	480,396.00	511,366.00	.00	.00	511,366.00	.00
	REVENUE	3,728,973.23	3,759,943.23	2,806,150.91	924,027.69	953,792.32	74.63
	TOTAL FUND REVENUE	3,728,973.23	3,759,943.23	2,806,150.91	924,027.69	953,792.32	74.63
	POLICE						
207-301-704.001	POLICE: CLERICAL WAGE P-T	32,000.00	32,000.00	5,063.59	1,264.37	26,936.41	15.82
207-301-710.000	POLICE: EMPLOYER PAYROLL TAX	2,800.00	2,800.00	387.36	96.72	2,412.64	13.83
207-301-729.001	POLICE: DISASTER RECOVERY	5,000.00	5,000.00	.00	.00	5,000.00	.00
207-301-807.000	POLICE: OAKLAND CO SHER CONT	2,806,373.00	2,806,373.00	.00	.00	2,806,373.00	.00
207-301-807.002	POLICE:SCHOOL RESOURCE OFFICE	111,300.00	111,300.00	.00	.00	111,300.00	.00
207-301-807.003	POLICE: MINI CONTRACT	12,000.00	12,000.00	.00	.00	12,000.00	.00
207-301-807.004	POLICE: OVERTIME	200,000.00	200,000.00	.00	.00	200,000.00	.00
207-301-920.000	POLICE: UTILITIES	14,000.00	14,000.00	1,037.26	593.58	12,962.74	7.41
207-301-935.000	POLICE: SHERIFF'S MAINT	12,000.00	12,000.00	1,143.50	1,086.75	10,856.50	9.53
207-301-940.000	POLICE: SUBSTATION LEASE/LC	28,000.00	28,000.00	4,666.66	2,333.33	23,333.34	16.67
207-301-955.000	POLICE: MISCELLANEOUS	5,000.00	5,000.00	.00	.00	5,000.00	.00
207-301-971.000	POLICE: RESERVE EQUIPMENT	1,000.00	1,000.00	.00	.00	1,000.00	.00
207-301-971.001	POLICE: EQUIP CAP OUTLAY	9,500.00	9,500.00	.00	.00	9,500.00	.00
207-301-971.002	POLICE: BUILDING REN	490,000.00	520,970.00	168,769.31	168,769.31	352,200.69	32.40
	TOTAL POLICE	3,728,973.00	3,759,943.00	181,067.68	174,144.06	3,578,875.32	4.82
	TOTAL FUND EXPENDITURES	3,728,973.00	3,759,943.00	181,067.68	174,144.06	3,578,875.32	4.82
	NET REVENUE OVER EXPENDITURES	.23	.23	2,625,083.23	749,883.63	2,625,083.00	

REFUSE FUND

ASSETS

227-000-010.000 CASH - COMBINED SAVINGS

1,105,739.36

TOTAL ASSETS

1,105,739.36

_

LIABILITIES AND EQUITY

FUND EQUITY

227-000-390.000	FUND BALANCE REVENUE OVER EXPENDITURES - YTD	243,208.74 862,530.62	
	TOTAL FUND EQUITY		1,105,739.36

TOTAL LIABILITIES AND EQUITY

1,105,739.36

REFUSE FUND

		ORIGINAL BUDGET	AMENDED BUDGET	YTD ACTUAL	CUR MONTH	VARIANCE	% OF BUDGET
	REVENUE						
227-000-626.000	REFUSE COLLECTION	1,105,500.00	1,105,500.00	1,037,676.14	252,024.97	67,823.86	93.86
227-000-665.000	INTEREST EARNINGS	5,000.00	5,000.00	53.74	23.91	4,946.26	1.07
227-000-677.000	MISCELLANEOUS	.00	.00	675.00	317.00	(675.00)	.00
227-000-692.000	APPROPRIATION FUND BAL.	71,137.00	71,137.00	.00	.00	71,137.00	.00
	REVENUE	1,181,637.00	1,181,637.00	1,038,404.88	252,365.88	143,232.12	87.88
	TOTAL FUND REVENUE	1,181,637.00	1,181,637.00	1,038,404.88	252,365.88	143,232.12	87.88
	REFUSE						
227-526-703.000	REFUSE: CLERICAL WAGE F-T	.00	.00	562.50	.00	(562.50)	.00
227-526-801.000	REFUSE: CONTRACTOR	1,087,000.00	1,087,000.00	175,311.76	87,655.88	911,688.24	16.13
227-526-812.000	REFUSE: FUND ADMIN COSTS	27,637.00	27,637.00	.00	.00	27,637.00	.00
227-526-813.001	REFUSE: THIRD PARTY EXPENSES	2,000.00	2,000.00	.00	.00	2,000.00	.00
227-526-967.000	REFUSE: COMM SERVICE PROJ	65,000.00	65,000.00	.00	.00	65,000.00	.00
	TOTAL REFUSE	1,181,637.00	1,181,637.00	175,874.26	87,655.88	1,005,762.74	14.88
	TOTAL FUND EXPENDITURES	1,181,637.00	1,181,637.00	175,874.26	87,655.88	1,005,762.74	14.88
	NET REVENUE OVER EXPENDITURES	.00	.00	862,530.62	164,710.00	862,530.62	

CAPITAL IMPROVEMENT FUND

ASSETS

401-000-010.000 CASH - COMBINED SAVINGS 401-000-084.494 DUE TO/FROM DDA

TOTAL ASSETS

5,452,400.71

5,342,820.01

109,580.70

_

LIABILITIES AND EQUITY

FUND EQUITY

401-000-390.000	FUND BALANCE REVENUE OVER EXPENDITURES - YTD	(5,763,143.58 310,742.87)		
	TOTAL FUND EQUITY			5,452,400.71	

TOTAL LIABILITIES AND EQUITY

5,452,400.71

CAPITAL IMPROVEMENT FUND

		ORIGINAL BUDGET	AMENDED BUDGET	YTD ACTUAL	CUR MONTH	VARIANCE	% OF BUDGET
	REVENUE						
401-000-644.000	ASSET SALE PROCEEDS	250,000.00	250,000.00	.00	.00	250,000.00	.00
401-000-665.000	INTEREST EARNINGS	10,000.00	10,000.00	633.72	358.94	9,366.28	6.34
401-000-665.001	INTEREST EARNINGS DDA LOAN	3,500.00	3,500.00	478.67	235.66	3,021.33	13.68
401-000-667.002	CELL TOWER LEASE	150,000.00	150,000.00	35,744.00	28,097.15	114,256.00	23.83
401-000-692.000	APPROPRIATION FUND BAL.	4,187,000.00	4,302,000.00	.00	.00	4,302,000.00	.00
	REVENUE	4,600,500.00	4,715,500.00	36,856.39	28,691.75	4,678,643.61	.78
	TOTAL FUND REVENUE	4,600,500.00	4,715,500.00	36,856.39	28,691.75	4,678,643.61	.78
	GENERAL GOVERNMENT						
401-261-971.001	TOWNSHIP IMPROVEMENTS	4,215,500.00	4,215,500.00	347,348.42	347,162.86	3,868,151.58	8.24
401-261-971.012	TOWNSHIP RELOCATION EXPENSES	25,000.00	25,000.00	227.57	100.00	24,772.43	.91
401-261-971.013	SEWER ANTICIPATION EXPENSE	100,000.00	100,000.00	.00	.00	100,000.00	.00
401-261-971.020	250 W LIVINGSTON IMPROVEMENTS	10,000.00	10,000.00	23.27	.00	9,976.73	.23
401-261-995.103	TRANSFER TO ROAD FUND	100,000.00	100,000.00	.00	.00	100,000.00	.00
	TOTAL GENERAL GOVERNMENT	4,450,500.00	4,450,500.00	347,599.26	347,262.86	4,102,900.74	7.81
	ANNEX						
401-523-971.000	ANNEX IMPROVEMENTS	20,000.00	20,000.00	.00	.00	20,000.00	.00
	TOTAL ANNEX	20,000.00	20,000.00	.00	.00	20,000.00	.00
	CEMETERY						
401-567-971.000	CEMETERY IMPROVEMENTS	25,000.00	25,000.00	.00	.00	25,000.00	.00
	TOTAL CEMETERY	25,000.00	25,000.00	.00	.00	25,000.00	.00
	PARKS						
401-751-971.000	HICKORY RIDGE PARK IMPROVEMEN	15,000.00	15,000.00	.00	.00	15,000.00	.00
401-751-971.001	DUCK LAKE PARK IMPROVEMENT	90,000.00	90,000.00	.00	.00	90,000.00	.00
401-751-971.002	NEW PARK PROPERTY	.00	115,000.00	.00	.00	115,000.00	.00
	TOTAL PARKS	105,000.00	220,000.00	.00	.00	220,000.00	.00
	TOTAL FUND EXPENDITURES	4,600,500.00	4,715,500.00	347,599.26	347,262.86	4,367,900.74	7.37
	NET REVENUE OVER EXPENDITURES	.00	.00	(310,742.87)	(318,571.11)	(310,742.87)	

FIRE CAPITAL FUND

ASSETS

402-000-010.000 CASH - COMBINED SAVINGS

3,425,783.07

TOTAL ASSETS

3,425,783.07

_

LIABILITIES AND EQUITY

FUND EQUITY

402-000-390.000	FUND BALANCE REVENUE OVER EXPENDITURES - YTD	2,635,117.53 790,665.54	
	TOTAL FUND EQUITY	_	3,425,783.07
	TOTAL LIABILITIES AND EQUITY		3,425,783.07

FIRE CAPITAL FUND

		ORIGINAL BUDGET	AMENDED BUDGET	YTD ACTUAL	CUR MONTH	VARIANCE	% OF BUDGET
	REVENUE						
402-000-402.000	CURRENT PROPERTY TAX	.00	856,101.00	812,231.26	653,961.26	43,869.74	94.88
402-000-402.001	MILLAGE PROP TAX REVENUE	856,101.00	.00	.00	(384,887.22)	.00	.00
402-000-665.000	INTEREST EARNINGS	.00	.00	923.33	444.57	(923.33)	.00
402-000-692.000	APPROPRIATION FUND BAL.	1,738,899.00	1,738,899.00	.00	.00	1,738,899.00	.00
402-000-699.000	OPERATING TRANSFER IN	250,000.00	250,000.00	.00	.00	250,000.00	.00
	REVENUE	2,845,000.00	2,845,000.00	813,154.59	269,518.61	2,031,845.41	28.58
	TOTAL FUND REVENUE	2,845,000.00	2,845,000.00	813,154.59	269,518.61	2,031,845.41	28.58
	FIRE						
402-336-971.003	CONSTR IN PROCESS FIRE MIL ST1	.00	.00	1,200.00	.00	(1,200.00)	.00
402-336-971.004	CONSTR IN PROCESS FIRE MIL ST2	2,300,000.00	2,300,000.00	21,289.05	21,289.05	2,278,710.95	.93
402-336-991.000	FIRE CAP: DEBT SVC PRINCIPAL	270,000.00	270,000.00	.00	.00	270,000.00	.00
402-336-993.001	FIRE CAP: DEBT SVC INTEREST	275,000.00	275,000.00	.00	.00	275,000.00	.00
	TOTAL FIRE	2,845,000.00	2,845,000.00	22,489.05	21,289.05	2,822,510.95	.79
	TOTAL FUND EXPENDITURES	2,845,000.00	2,845,000.00	22,489.05	21,289.05	2,822,510.95 	.79
	NET REVENUE OVER EXPENDITURES	.00	.00	790,665.54	248,229.56	790,665.54	

DOWNTOWN DEVELOPMENT FUND

494-000-010.000 494-000-019.000	ASSETS CASH - COMBINED SAVINGS TAXES RECEIVABLE	467,610.08 74,429.00	
	TOTAL ASSETS		542,039.08
	LIABILITIES AND EQUITY		
	LIABILITIES		
494-000-202.000 494-000-280.000 494-000-308.000	DEFERRED REVENUE	2,326.40 122,134.00 109,580.70	
	TOTAL LIABILITIES		234,041.10
	FUND EQUITY		
494-000-390.000	FUND BALANCE REVENUE OVER EXPENDITURES - YTD	234,009.61 73,988.37	
	TOTAL FUND EQUITY		307,997.98
	TOTAL LIABILITIES AND EQUITY		542,039.08

DOWNTOWN DEVELOPMENT FUND

		ORIGINAL BUDGET	AMENDED BUDGET	YTD ACTUAL	CUR MONTH	VARIANCE	% OF BUDGET
	REVENUE						
494-000-569.000	GRANT REVENUE	.00	.00	6,085.00	.00	(6,085.00)	.00
494-000-665.000	INTEREST EARNINGS	1,080.00	1,080.00	162.29	80.57	917.71	15.03
494-000-677.001	DDA EVENTS FUND	.00	.00	(335.00)	.00	335.00	.00
494-000-677.005	FUNDRAISING	3,000.00	3,000.00	(265.00)	.00	3,265.00	(8.83)
494-000-677.008	FARMERS MARKET RESERVATIONS	800.00	800.00	.00	.00	800.00	.00
494-000-677.010	TIF	209,000.00	209,000.00	79,935.55	59,583.46	129,064.45	38.25
	REVENUE	213,880.00	213,880.00	85,582.84	59,664.03	128,297.16	40.01
	TOTAL FUND REVENUE	213,880.00	213,880.00	85,582.84	59,664.03	128,297.16	40.01
	DOWNTOWN DEVELOPMENT AUTHO						
494-729-702.001	DDA: DIRECTOR	49,106.88	49,106.88	7,594.52	2,148.63	41,512.36	15.47
494-729-710.000	DDA: EMPLOYER PAYROLL TAX	3,756.68	3,756.68	581.02	164.38	3,175.66	15.47
494-729-720.002	DDA: RECORDING SECRETARY	1,200.00	1,200.00	.00	.00	1,200.00	.00
494-729-728.000	DDA: OFFICE SUPPLIES	1,000.00	1,000.00	276.50	276.50	723.50	27.65
494-729-729.000	DDA:MEETING PUBLIC ED SUPPLIES	500.00	500.00	80.00	80.00	420.00	16.00
494-729-801.000	DDA: PROF SERVICES	3,000.00	3,000.00	.00	.00	3,000.00	.00
494-729-801.001	DDA: MASTER PLAN	5,000.00	5,000.00	.00	.00	5,000.00	.00
494-729-808.000	DDA: CONSULTANT CASSIE BLASCY	9,000.00	9,000.00	828.00	828.00	8,172.00	9.20
494-729-808.001	DDA: SPECIAL PROJ CONSULTANT	4,000.00	4,000.00	.00	.00	4,000.00	.00
494-729-820.000	DDA: DUES/ED/TRAVEL	4,500.00	4,500.00	13.76	13.76	4,486.24	.31
494-729-850.000	DDA: WEBSITE	700.00	700.00	475.00	.00	225.00	67.86
494-729-880.001	DDA: PROMOTIONS	11,800.00	11,800.00	455.00	.00	11,345.00	3.86
494-729-880.002	DDA: ECONOMIC RESTRUCTURING	10,500.00	10,500.00	.00	.00	10,500.00	.00
494-729-880.003	DDA: DESIGN	36,900.00	36,900.00	.00	.00	36,900.00	.00
494-729-880.004	DDA: ORGANIZATION	2,100.00	2,100.00	.00	.00	2,100.00	.00
494-729-900.000	DDA: ADVERTISING/PRINTING	3,000.00	3,000.00	45.00	45.00	2,955.00	1.50
494-729-900.001	DDA: FUNDRAISER EXPENSE	3,000.00	3,000.00	.00	.00	3,000.00	.00
494-729-920.000	DDA: RENT/ UTILITIES	3,000.00	3,000.00	569.50	287.50	2,430.50	18.98
494-729-935.000	DDA: MAINTENANCE FOUR CORNER	4,000.00	4,000.00	.00	.00	4,000.00	.00
494-729-967.000	DDA: FARMERS' MARKET	6,000.00	6,000.00	197.50	197.50	5,802.50	3.29
494-729-967.002	DDA: DDA SPONSORSHIPS	3,000.00	3,000.00	.00	.00	3,000.00	.00
494-729-967.007	DDA:CART PROJECT	2,500.00	2,500.00	.00	.00	2,500.00	.00
494-729-991.000	DDA: PRINCIPAL EXP-BUDGET ONLY	38,752.00	38,752.00	.00	.00	38,752.00	.00
494-729-993.000	DDA: INTEREST EXPENSE	6,500.00	6,500.00	478.67	235.66	6,021.33	7.36
	TOTAL DOWNTOWN DEVELOPMENT	212,815.56	212,815.56	11,594.47	4,276.93	201,221.09	5.45
	TOTAL FUND EXPENDITURES	212,815.56	212,815.56	11,594.47	4,276.93	201,221.09	5.45
	NET REVENUE OVER EXPENDITURES	1,064.44	1,064.44	73,988.37	55,387.10	72,923.93	

WATER SYSTEM

ASSETS

591-000-001.000 591-000-001.001 591-000-010.000 591-000-033.000 591-000-035.000	CASH - CHECKING CASH - DEBT CASH - COMBINED SAVINGS UTILITY RECEIVABLE WATER SYSTE UNBILLED RECEIVABLE WATER SYST WATERMAINS		485,684.09 1.41 40,986.09 144,204.99 87,329.49 8 029 049 92
591-000-055.000 591-000-152.000 591-000-153.000	WATERMAINS A/D WATER MAINS	(8,029,049.92 553,697.57)
591-000-158.000	CONSTRUCTION IN PROGRESS		16,234.64

TOTAL ASSETS

8,249,793.06

LIABILITIES AND EQUITY

LIABILITIES

591-000-202.001 591-000-209.000 591-000-214.000 591-000-251.000 591-000-300.000 591-000-300.001	ACCOUNTS PAYABLE VOUCHER INTEREST PAYABLE DUE TO OTHER FUNDS-INVENTORY ACCOUNTS PAYABLE ACCRUED INT BONDS PAYABLE CURRENT WATER SY SPECIAL ASSESSMENT BOND	6,677.23 1,637.50 5,555.36 .65 67,000.00 588,000.00	
	TOTAL LIABILITIES		668,870.74
591-000-373.000 591-000-392.000 591-000-392.001	FUND EQUITY CONTRIBUTED CAPITAL NET POSITI MAJOR MAINT.RESERVE-RESTRICTED EMERG.MAINT.RESERVE-RESTRICTED	6,836,587.00 81,484.79 77.058.04	
591-000-392.001	CAP. IMPRV RESERVE-RESTRICTED	77,058.94 568,809.64	
591-000-399.000	UNRESTRICTED NET ASSETS REVENUE OVER EXPENDITURES - YTD	(70,700.79) 87,682.74	
	TOTAL FUND EQUITY		7,580,922.32

TOTAL LIABILITIES AND EQUITY

8,249,793.06

WATER SYSTEM

		ORIGINAL BUDGET	AMENDED BUDGET	YTD ACTUAL	CUR MONTH	VARIANCE	% OF BUDGET
	REVENUE						
591-000-082.000	TRANSFER IN FROM OAKLAND CTY	.00	.00	19,440.52	19,440.52	(19,440.52)	.00
	REVENUE	.00	.00	19,440.52	19,440.52	(19,440.52)	.00
	TOTAL FUND REVENUE	.00	.00	19,440.52	19,440.52	(19,440.52)	.00
	WATER						
591-536-812.000	FUND ADMINISTRATION COST	.00	.00	194.53	.00	(194.53)	.00
591-536-921.000	SYSTEMS	.00	.00	(22,949.45)	2,539.56	22,949.45	.00
591-536-921.001	PLAN REVIEW & PERMITTING	.00	.00	214.15	.00	(214.15)	.00
591-536-921.002	MAPPING UNIT	.00	.00	1,335.40	325.86	(1,335.40)	.00
591-536-935.000	MAINTENANCE	.00	.00	4,572.61	2,397.41	(4,572.61)	.00
591-536-938.001	WATER SYSTEMS	.00	.00	7,210.17	4,368.27	(7,210.17)	.00
591-536-938.002	WATER MAINTENANCE	.00	.00	5,002.18	2,384.39	(5,002.18)	.00
591-536-938.003	PUMP MAINTENANCE	.00	.00	39,432.68	17,758.49	(39,432.68)	.00
591-536-971.001	WATER CAPITAL EQUIPMT IMPROVM	.00	.00	28,264.52	.00	(28,264.52)	.00
	TOTAL WATER	.00	.00	63,276.79	29,773.98	(63,276.79)	.00
	TOTAL FUND EXPENDITURES	.00	.00	63,276.79	29,773.98	(63,276.79)	.00
	NET REVENUE OVER EXPENDITURES	.00	.00	(43,836.27)	(10,333.46)	(43,836.27)	

HIGHLAND ADVISORY COUNCIL

	ASSETS		
702-000-010.000	CASH - COMBINED SAVINGS	16,933.47	
	TOTAL ASSETS	_	16,933.47
	LIABILITIES AND EQUITY		
	FUND EQUITY		
702-000-390.000	FUND BALANCE REVENUE OVER EXPENDITURES - YTD	16,829.47 104.00	
	TOTAL FUND EQUITY		16,933.47

TOTAL LIABILITIES AND EQUITY

16,933.47

HIGHLAND ADVISORY COUNCIL

		ORIGINAL BUDGET	AMENDED BUDGET	YTD ACTUAL	CUR MONTH	VARIANCE	% OF BUDGET
	REVENUE						
702-000-674.000	CONTRIBUTIONS	.00	.00	1,771.44	1,093.33	(1,771.44)	.00
	REVENUE	.00	.00	1,771.44	1,093.33	(1,771.44)	.00
	TOTAL FUND REVENUE	.00	.00	1,771.44	1,093.33	(1,771.44)	.00
	GENERAL GOVERNMENT						
702-261-729.000	HAAC: DEDUCTIONS	.00	.00	1,667.44	1,667.44	(1,667.44)	.00
	TOTAL GENERAL GOVERNMENT	.00	.00	1,667.44	1,667.44	(1,667.44)	.00
	TOTAL FUND EXPENDITURES	.00	.00	1,667.44	1,667.44	(1,667.44)	.00
	NET REVENUE OVER EXPENDITURES	.00	.00	104.00	(574.11)	104.00	

CURRENT TAX COLLECT

ASSETS

	CASH - COMBINED SAVINGS TAXES RECEIVABLE-OTHER GOVTS DUE TO/FR GENERAL FUND	(251,931.03 1,248,656.04 2,457.01)		
	TOTAL ASSETS				1,498,130.06
	LIABILITIES AND EQUITY				
	LIABILITIES				
703-000-274.000 703-000-280.000	TAX COLLECTIONS TO DISTRIBUTE DEFERRED REVENUE		249,697.96 1,248,656.04		
	TOTAL LIABILITIES				1,498,354.00
	FUND EQUITY				
	REVENUE OVER EXPENDITURES - YTD	(223.94)		
	TOTAL FUND EQUITY			(223.94)
	TOTAL LIABILITIES AND EQUITY				1,498,130.06

CURRENT TAX COLLECT

		ORIGINAL BUDGET	AMENDED BUDGET	YTD ACTUAL	CUR MONTH	VARIANCE	% OF BUDGET
	REVENUE						
703-000-665.000	INTEREST EARNINGS	.00	.00	278.06	125.03	(278.06)	.00
	REVENUE	.00	.00	278.06	125.03	(278.06)	.00
	TOTAL FUND REVENUE	.00	.00	278.06	125.03	(278.06)	.00
	TRUST & AGENCY ADMIN						
703-255-822.000	TAX: BANK FEES	.00	.00	502.00	257.00	(502.00)	.00
	TOTAL TRUST & AGENCY ADMIN	.00	.00	502.00	257.00	(502.00)	.00
	TOTAL FUND EXPENDITURES	.00	.00	502.00	257.00	(502.00)	.00
	NET REVENUE OVER EXPENDITURES	.00	.00	(223.94)	(131.97)	(223.94)	

POST-RETIREMENT BENEFITS

ASSETS

_

737-000-017.001	CASH - COMBINED SAVINGS MUTUAL FUNDS LPL INVESTMENTS	5	199,379.03 648,424.15 48,860.00	
	TOTAL ASSETS			896,663.18
	LIABILITIES AND EQUITY			
	FUND EQUITY			

737-000-390.000	FUND BALANCE REVENUE OVER EXPENDITURES - YTD	(954,151.58 57,488.40)	
	TOTAL FUND EQUITY		_	896,663.18
	TOTAL LIABILITIES AND EQUITY			896,663.18

POST-RETIREMENT BENEFITS

		ORIGINAL BUDGET	AMENDED BUDGET	YT	DACTUAL	CUR MONTH	VARIANCE	% OF BUDGET
	REVENUE							
737-000-665.000	INTEREST EARNINGS	20,000.00	20,000.00		2,567.69	1,271.44	17,432.31	12.84
737-000-669.001	GAINS/LOSSES	.00	.00	(52,382.59)	(17,074.13)	52,382.59	.00
737-000-692.002	APPROPRIATION FUND BAL.	68,000.00	68,000.00		.00	.00	68,000.00	.00
	REVENUE	88,000.00	88,000.00	(49,814.90)	(15,802.69)	137,814.90	(56.61)
	TOTAL FUND REVENUE	88,000.00	88,000.00	(49,814.90)	(15,802.69)	137,814.90	(56.61)
	GENERAL GOVERNMENT PERSONNE							
737-279-719.000	RETIREE OPEB EXPENSE	80,000.00	80,000.00		5,322.94	3,300.64	74,677.06	6.65
737-279-822.000	OPEB: BANK FEES	8,000.00	8,000.00		2,350.56	35.00	5,649.44	29.38
	TOTAL GENERAL GOVERNMENT PER	88,000.00	88,000.00		7,673.50	3,335.64	80,326.50	8.72
	TOTAL FUND EXPENDITURES	88,000.00	88,000.00		7,673.50	3,335.64	80,326.50	8.72
	NET REVENUE OVER EXPENDITURES	.00	.00	(57,488.40)	(19,138.33)	(57,488.40)	

DUCK LAKE ASSOC

ASSETS

764-000-010.000 CASH - COMBINED SAVINGS

415,107.95

_

TOTAL ASSETS

415,107.95

LIABILITIES AND EQUITY

FUND EQUITY

764-000-390.000	FUND BALANCE REVENUE OVER EXPENDITURES - YTD	192,095.02 223,012.93	
	TOTAL FUND EQUITY		415,107.95
	TOTAL LIABILITIES AND EQUITY		415,107.95

DUCK LAKE ASSOC

		ORIGINAL BUDGET	AMENDED BUDGET	YTD ACTUAL	CUR MONTH	VARIANCE	% OF BUDGET
	REVENUE						
764-000-581.000	CONTRIBUTIONS	.00	.00	229,169.67	90,434.46	(229,169.67)	.00
764-000-665.000	INTEREST EARNINGS	.00	.00	5.51	2.91	(5.51)	.00
	REVENUE	.00	.00	229,175.18	90,437.37	(229,175.18)	.00
	TOTAL FUND REVENUE	.00	.00	229,175.18	90,437.37	(229,175.18)	.00
	TRUST & AGENCY ADMIN						
764-255-956.000	DUCK LAKE: DEDUCTIONS	.00	.00	6,162.25	6,057.32	(6,162.25)	.00
	TOTAL TRUST & AGENCY ADMIN	.00	.00	6,162.25	6,057.32	(6,162.25)	.00
	TOTAL FUND EXPENDITURES	.00	.00	6,162.25	6,057.32	(6,162.25)	.00
	NET REVENUE OVER EXPENDITURES	.00	.00	223,012.93	84,380.05	223,012.93	

HIGHLAND LAKE ASSOC

	ASSETS		
765-000-010.000	CASH - COMBINED SAVINGS	79,278.45	
	TOTAL ASSETS		79,278.45
	LIABILITIES AND EQUITY		
	FUND EQUITY		
765-000-390.000	FUND BALANCE REVENUE OVER EXPENDITURES - YTD	60,946.57 18,331.88	
	TOTAL FUND EQUITY		79,278.45
	TOTAL LIABILITIES AND EQUITY		79,278.45

HIGHLAND LAKE ASSOC

		ORIGINAL BUDGET	AMENDED BUDGET	YTD ACTUAL	CUR MONTH	VARIANCE	% OF BUDGET
	REVENUE						
765-000-581.000	CONTRIBUTIONS	.00	.00	19,146.76	8,447.10	(19,146.76)	.00
765-000-665.000	INTEREST EARNINGS	.00	.00	1.12	.56	(1.12)	.00
	REVENUE	.00	.00	19,147.88	8,447.66	(19,147.88)	.00
	TOTAL FUND REVENUE	.00	.00	19,147.88	8,447.66	(19,147.88)	.00
	TRUST & AGENCY ADMIN						
765-255-956.000	HIGHLAND LAKE: DEDUCTIONS	.00	.00	816.00	.00	(816.00)	.00
	TOTAL TRUST & AGENCY ADMIN	.00	.00	816.00	.00	(816.00)	.00
	TOTAL FUND EXPENDITURES	.00	.00	816.00	.00	(816.00)	.00
	NET REVENUE OVER EXPENDITURES	.00	.00	18,331.88	8,447.66	18,331.88	

TAGGETT LAKE ASSOC

	ASSETS		
766-000-010.000	CASH - COMBINED SAVINGS	83,595.33	
	TOTAL ASSETS	=	83,595.33
	LIABILITIES AND EQUITY		
	FUND EQUITY		
766-000-390.000	FUND BALANCE REVENUE OVER EXPENDITURES - YTD	74,701.13 8,894.20	
	TOTAL FUND EQUITY		83,595.33
	TOTAL LIABILITIES AND EQUITY	=	83,595.33

TAGGETT LAKE ASSOC

		ORIGINAL BUDGET	AMENDED BUDGET	YTD ACTUAL	CUR MONTH	VARIANCE	% OF BUDGET
	REVENUE						
766-000-581.000	CONTRIBUTIONS	.00	.00	11,100.00	4,500.00	(11,100.00)	.00
766-000-665.000	INTEREST EARNINGS	.00	.00	1.22	.59	(1.22)	.00
	REVENUE	.00	.00	11,101.22	4,500.59	(11,101.22)	.00
	TOTAL FUND REVENUE	.00	.00	11,101.22	4,500.59	(11,101.22)	.00
	TRUST & AGENCY ADMIN						
766-255-956.000	TAGGETT LAKE: DEDUCTIONS	.00	.00	2,207.02	1,381.58	(2,207.02)	.00
	TOTAL TRUST & AGENCY ADMIN	.00	.00	2,207.02	1,381.58	(2,207.02)	.00
	TOTAL FUND EXPENDITURES	.00	.00	2,207.02	1,381.58	(2,207.02)	.00
	NET REVENUE OVER EXPENDITURES	.00	.00	8,894.20	3,119.01	8,894.20	

KELLOGG LAKE ASSOC

	ASSETS		
767-000-010.000	CASH - COMBINED SAVINGS	56,011.60	
	TOTAL ASSETS		56,011.60
	LIABILITIES AND EQUITY		
	FUND EQUITY		
767-000-390.000	FUND BALANCE REVENUE OVER EXPENDITURES - YTD	43,503.16 12,508.44	
	TOTAL FUND EQUITY		56,011.60
	TOTAL LIABILITIES AND EQUITY		56,011.60

KELLOGG LAKE ASSOC

		ORIGINAL BUDGET	AMENDED BUDGET	YTD ACTUAL	CUR MONTH	VARIANCE	% OF BUDGET
	REVENUE						
767-000-581.000	CONTRIBUTIONS	.00	.00	12,518.67	5,987.19	(12,518.67)	.00
767-000-665.000	INTEREST EARNINGS	.00	.00	.78	.39	(.78)	.00
	REVENUE	.00	.00	12,519.45	5,987.58	(12,519.45)	.00
	TOTAL FUND REVENUE	.00	.00	12,519.45	5,987.58	(12,519.45)	.00
	TRUST & AGENCY ADMIN						
767-255-956.000	KELLOGG LAKE: DEDUCTIONS	.00	.00	11.01	5.46	(11.01)	.00
	TOTAL TRUST & AGENCY ADMIN	.00	.00	11.01	5.46	(11.01)	.00
	TOTAL FUND EXPENDITURES	.00	.00	11.01	5.46	(11.01)	.00
	NET REVENUE OVER EXPENDITURES	.00	.00	12,508.44	5,982.12	12,508.44	

CHARLICK LAKE ASSOC

	ASSETS		
768-000-010.000	CASH - COMBINED SAVINGS	63,321.23	
	TOTAL ASSETS	=	63,321.23
	LIABILITIES AND EQUITY		
	FUND EQUITY		
768-000-390.000	FUND BALANCE REVENUE OVER EXPENDITURES - YTD	37,270.85 26,050.38	
		20,030.36	00.004.00
	TOTAL FUND EQUITY	_	63,321.23
	TOTAL LIABILITIES AND EQUITY	=	63,321.23

CHARLICK LAKE ASSOC

		ORIGINAL BUDGET	AMENDED BUDGET	YTD ACTUAL	CUR MONTH	VARIANCE	% OF BUDGET
	REVENUE						
768-000-581.000	CONTRIBUTIONS	.00	.00	26,079.27	9,580.14	(26,079.27)	.00
768-000-665.000	INTEREST EARNINGS	.00	.00	.86	.44	(.86)	.00
	REVENUE	.00	.00	26,080.13	9,580.58	(26,080.13)	.00
	TOTAL FUND REVENUE	.00	.00	26,080.13	9,580.58	(26,080.13)	.00
	TRUST & AGENCY ADMIN						
768-255-956.000	CHARLICK LAKE: DEDUCTIONS	.00	.00	29.75	14.76	(29.75)	.00
	TOTAL TRUST & AGENCY ADMIN	.00	.00	29.75	14.76	(29.75)	.00
	TOTAL FUND EXPENDITURES	.00	.00	29.75	14.76	(29.75)	.00
	NET REVENUE OVER EXPENDITURES	.00	.00	26,050.38	9,565.82	26,050.38	

WOODRUFF LAKE ASSOC

	ASSETS		
769-000-010.000	CASH - COMBINED SAVINGS	59,310.79	
	TOTAL ASSETS	=	59,310.79
	LIABILITIES AND EQUITY		
	FUND EQUITY		
769-000-390.000	FUND BALANCE REVENUE OVER EXPENDITURES - YTD	47,204.93 12,105.86	
	TOTAL FUND EQUITY		59,310.79
	TOTAL LIABILITIES AND EQUITY	=	59,310.79

WOODRUFF LAKE ASSOC

		ORIGINAL BUDGET	AMENDED BUDGET	YTD ACTUAL	CUR MONTH	VARIANCE	% OF BUDGET
	REVENUE						
769-000-581.000	CONTRIBUTIONS	.00	.00	12,158.95	4,158.95	(12,158.95)	.00
769-000-665.000	INTEREST EARNINGS	.00	.00	.85	.42	(.85)	.00
	REVENUE	.00	.00	12,159.80	4,159.37	(12,159.80)	.00
	TOTAL FUND REVENUE	.00	.00	12,159.80	4,159.37	(12,159.80)	.00
	TRUST & AGENCY ADMIN						
769-255-956.000	WOODRUFF LAKE: DEDUCTIONS	.00	.00	53.94	29.52	(53.94)	.00
	TOTAL TRUST & AGENCY ADMIN	.00	.00	53.94	29.52	(53.94)	.00
	TOTAL FUND EXPENDITURES	.00	.00	53.94	29.52	(53.94)	.00
	NET REVENUE OVER EXPENDITURES	.00	.00	12,105.86	4,129.85	12,105.86	

WHITE LAKE IMPROVEMENT

ASSETS

770-000-010.000 CASH - COMBINED SAVINGS

207,506.22

_

TOTAL ASSETS

207,506.22

LIABILITIES AND EQUITY

FUND EQUITY

770-000-390.000	FUND BALANCE REVENUE OVER EXPENDITURES - YTD	166,499.95 41,006.27	
	TOTAL FUND EQUITY	-	207,506.22
	TOTAL LIABILITIES AND EQUITY		207,506.22

WHITE LAKE IMPROVEMENT

		ORIGINAL BUDGET	AMENDED BUDGET	YTD ACTUAL	CUR MONTH	VARIA		% OF BUDGET
	REVENUE							
770-000-581.000	CONTRIBUTIONS	.00	.00	41,003.30	13,533.32	(41,	003.30)	.00
770-000-665.000	INTEREST EARNINGS	.00	.00	2.97	1.45	(2.97)	.00
	REVENUE	.00	.00	41,006.27	13,534.77	(41,	006.27)	.00
	TOTAL FUND REVENUE	.00	.00	41,006.27	13,534.77	(41,	006.27)	.00
	NET REVENUE OVER EXPENDITURES	.00	.00	41,006.27	13,534.77	41,	006.27	

TOMAHAWK LAKE IMPROVEMENT

	ASSETS		
771-000-010.000	CASH - COMBINED SAVINGS	4,699.87	
	TOTAL ASSETS		4,699.87
	LIABILITIES AND EQUITY		
771-000-390.000	FUND EQUITY FUND BALANCE REVENUE OVER EXPENDITURES - YTD	941.05 3,758.82	
	TOTAL FUND EQUITY		4,699.87
	TOTAL LIABILITIES AND EQUITY		4,699.87

TOMAHAWK LAKE IMPROVEMENT

		ORIGINAL BUDGET	AMENDED BUDGET	YTD ACTUAL	CUR MONTH	VARIANCE	% OF BUDGET
	REVENUE						
771-000-581.000	CONTRIBUTIONS	.00	.00	3,758.77	1,582.64	(3,758.77)	.00
771-000-665.000	INTEREST EARNINGS	.00	.00	.05	.03	(.05)	.00
	REVENUE	.00	.00	3,758.82	1,582.67	(3,758.82)	.00
	TOTAL FUND REVENUE	.00	.00	3,758.82	1,582.67	(3,758.82)	.00
	NET REVENUE OVER EXPENDITURES	.00	.00	3,758.82	1,582.67	3,758.82	

GOURD LAKE IMPROVEMENT

773-000-010.000	ASSETS CASH - COMBINED SAVINGS	3,182.91	
	TOTAL ASSETS		3,182.91
	LIABILITIES AND EQUITY		
	FUND EQUITY		
773-000-390.000	FUND BALANCE REVENUE OVER EXPENDITURES - YTD	2,941.10 241.81	
	TOTAL FUND EQUITY		3,182.91
	TOTAL LIABILITIES AND EQUITY		3,182.91

GOURD LAKE IMPROVEMENT

		ORIGINAL BUDGET	AMENDED BUDGET	YTD ACTUAL	CUR MONTH	VARIANCE	% OF BUDGET
	REVENUE						
773-000-581.000	CONTRIBUTIONS	.00	.00	2,768.25	535.80	(2,768.25)	.00
773-000-665.000	INTEREST EARNINGS	.00	.00	.06	.02	(.06)	.00
	REVENUE	.00	.00	2,768.31	535.82	(2,768.31)	.00
	TOTAL FUND REVENUE	.00	.00	2,768.31	535.82	(2,768.31)	.00
	TRUST & AGENCY ADMIN						
773-255-956.000	GOURD LAKE: DEDUCTIONS	.00	.00	2,526.50	2,450.00	(2,526.50)	.00
	TOTAL TRUST & AGENCY ADMIN	.00	.00	2,526.50	2,450.00	(2,526.50)	.00
	TOTAL FUND EXPENDITURES	.00	.00	2,526.50	2,450.00	(2,526.50)	.00
	NET REVENUE OVER EXPENDITURES	.00	.00	241.81	(1,914.18)	241.81	

CHARTER TOWNSHIP OF HIGHLAND BALANCE SHEET FEBRUARY 28, 2022

PENNINSULA LAKE

	ASSETS		
774-000-010.000	CASH - COMBINED SAVINGS	10,858.54	
	TOTAL ASSETS	=	10,858.54
	LIABILITIES AND EQUITY		
	FUND EQUITY		
774-000-390.000	FUND BALANCE REVENUE OVER EXPENDITURES - YTD	6,202.39 4,656.15	
	TOTAL FUND EQUITY		10,858.54
	TOTAL LIABILITIES AND EQUITY	=	10,858.54

CHARTER TOWNSHIP OF HIGHLAND REVENUES WITH COMPARISON TO BUDGET FOR THE 2 MONTHS ENDING FEBRUARY 28, 2022

PENNINSULA LAKE

		ORIGINAL BUDGET	AMENDED BUDGET	YTD ACTUAL	CUR MONTH	VARIANCE	% OF BUDGET
	REVENUE						
774-000-581.000	CONTRIBUTIONS	.00	.00	4,656.00	2,619.00	(4,656.00)	.00
774-000-665.000	INTEREST EARNINGS	.00	.00	.15	.08	(.15)	.00
	REVENUE	.00	.00	4,656.15	2,619.08	(4,656.15)	.00
	TOTAL FUND REVENUE	.00	.00	4,656.15	2,619.08	(4,656.15)	.00
	NET REVENUE OVER EXPENDITURES	.00	.00	4,656.15	2,619.08	4,656.15	

CHARTER TOWNSHIP OF HIGHLAND BALANCE SHEET FEBRUARY 28, 2022

LOWER PETTIBONE LAKE

775-000-010.000	ASSETS CASH - COMBINED SAVINGS	10,321.57	
	TOTAL ASSETS		10,321.57
	LIABILITIES AND EQUITY		
775-000-390.000	FUND EQUITY FUND BALANCE REVENUE OVER EXPENDITURES - YTD	5,171.43 5,150.14	
	TOTAL FUND EQUITY		10,321.57
	TOTAL LIABILITIES AND EQUITY	=	10,321.57

CHARTER TOWNSHIP OF HIGHLAND REVENUES WITH COMPARISON TO BUDGET FOR THE 2 MONTHS ENDING FEBRUARY 28, 2022

LOWER PETTIBONE LAKE

		ORIGINAL BUDGET	AMENDED BUDGET	YTD ACTUAL		VARIANCE	% OF BUDGET
	REVENUE						
775-000-581.000	CONTRIBUTIONS	.00	.00	5,150.00	1,854.00	(5,150.00)	.00
775-000-665.000	INTEREST EARNINGS	.00	.00	.14	.07	(.14)	.00
	REVENUE	.00	.00	5,150.14	1,854.07	(5,150.14)	.00
	TOTAL FUND REVENUE	.00	.00	5,150.14	1,854.07	(5,150.14)	.00
	NET REVENUE OVER EXPENDITURES	.00	.00	5,150.14	1,854.07	5,150.14	

CHARTER TOWNSHIP OF HIGHLAND BALANCE SHEET FEBRUARY 28, 2022

DUNLEAVY/LEONARD LAKE

	ASSETS		
776-000-010.000	CASH - COMBINED SAVINGS	15,209.30	
	TOTAL ASSETS	=	15,209.30
	LIABILITIES AND EQUITY		
	FUND EQUITY		
776-000-390.000	FUND BALANCE REVENUE OVER EXPENDITURES - YTD	4,716.53 10,492.77	
	TOTAL FUND EQUITY	_	15,209.30
	TOTAL LIABILITIES AND EQUITY	=	15,209.30

CHARTER TOWNSHIP OF HIGHLAND REVENUES WITH COMPARISON TO BUDGET FOR THE 2 MONTHS ENDING FEBRUARY 28, 2022

DUNLEAVY/LEONARD LAKE

		ORIGINAL BUDGET	AMENDED BUDGET	YTD ACTUAL	CUR MONTH	VARIANCE	% OF BUDGET
	REVENUE						
776-000-581.000	CONTRIBUTIONS	.00	.00	10,492.55	1,880.00	(10,492.55)	.00
776-000-665.000	INTEREST EARNINGS	.00	.00	.22	.11	(.22)	.00
	REVENUE	.00	.00	10,492.77	1,880.11	(10,492.77)	.00
	TOTAL FUND REVENUE	.00	.00	10,492.77	1,880.11	(10,492.77)	.00
	NET REVENUE OVER EXPENDITURES	.00	.00	10,492.77	1,880.11	10,492.77	

CHARTER TOWNSHIP OF HIGHLAND FIRE DEPARTMENT

MONTHLY REPORT

HOW AN

MUNIALI REPORT	
February-22	
<u>Last Year (2021)</u>	<u>This Year (2022)</u>
\$10,403.27	\$7,880.05
\$14,683.71	\$17,577.76
\$10,708.91	\$9,024.15
\$35,795.89	\$34,481.96
\$73,277.56	\$73,713.54
237	309
	309 uns Ahead of Last Year 72
1754 Rt	uns Ahead of Last Year 72
1754 Ru <u>Last Month</u>	uns Ahead of Last Year 72 <u>This Month</u>
1754 Ru <u>Last Month</u> \$3,021,160.00	uns Ahead of Last Year 72 <u>This Month</u> \$305,000.00
1754 Rt <u>Last Month</u> \$3,021,160.00 \$0.00	uns Ahead of Last Year 72 <u>This Month</u> \$305,000.00 \$5,000.00
1754 Ru <u>Last Month</u> \$3,021,160.00 \$0.00 0%	uns Ahead of Last Year 72 <u>This Month</u> \$305,000.00 \$5,000.00 2%
1754 Ro <u>Last Month</u> \$3,021,160.00 \$0.00 0% 5.73	uns Ahead of Last Year 72 <u>This Month</u> \$305,000.00 \$5,000.00 2% 6.25
1754 Rt <u>Last Month</u> \$3,021,160.00 \$0.00 0% 5.73 134	Uns Ahead of Last Year 72 <u>This Month</u> \$305,000.00 \$5,000.00 2% 6.25 120
1754 Rt <u>Last Month</u> \$3,021,160.00 \$0.00 0% 5.73 134 30	Uns Ahead of Last Year 72 <u>This Month</u> \$305,000.00 \$5,000.00 2% 6.25 120 25
1754 Rt Last Month \$3,021,160.00 \$0.00 0% 5.73 134 30 3	Uns Ahead of Last Year 72 <u>This Month</u> \$305,000.00 \$5,000.00 2% 6.25 120 25 4
1754 Rt Last Month \$3,021,160.00 \$0.00 0% 5.73 134 30 3 2	Uns Ahead of Last Year 72 <u>This Month</u> \$305,000.00 \$5,000.00 2% 6.25 120 25 4 2
1754 Rt Last Month \$3,021,160.00 \$0.00 0% 5.73 134 30 3 2 164	Uns Ahead of Last Year 72 <u>This Month</u> \$305,000.00 \$5,000.00 2% 6.25 120 25 4 2 145
	Last Year (2021) \$10,403.27 \$14,683.71 \$10,708.91 \$35,795.89



Highland Township Public Library Board Meeting Minutes Tuesday, February 1, 2022

Members Present: C. Dombrowski, J. Gaglio, C. Hamill, J. Matthews, K. Polidori, and Director B. Dunseth

Members Absent: D. Mecklenborg

Guest: None

The Highland Township Library Board meeting was called to order at 5:33 pm by K. Polidori.

Motion: C. Hamill moved and J. Matthews seconded to approve the modified agenda. Unanimous vote; motion carried.

FYI: Budget report for January, 2022; positive feedback being received regarding elimination of overdue fines (with the exception of lost or damaged items).

Motion: C. Hamill moved and J. Matthews seconded to approve the revised Board Meeting minutes of January 4, 2022. Roll call - unanimous vote; motion carried.

Bills: Total bills for January, 2022 are \$42,472.10. Total bills for February, 2022 are \$29,089.15 with the addition of 2 Moms & A Mop, Accident Fund General Insurance Co., Allegra Print & Imaging, Applied Imaging, Digital Document Store, DTE Energy, Gale, Midwest Tape, Spinal Column, and T-Mobile, when received.

Motion: C. Hamill moved and J. Matthews seconded to approve the January, 2022 and February, 2022 bills. Roll call - unanimous vote; motion carried.

Director's Report: Available for review.

Communications: "Proclamation for Marion Reed upon her retirement" was shared. The Friends sold 239 book bundles, for a total of \$1,439.

UNFINISHED BUSINESS

Building Maintenance: Both fireplaces have been cleaned and are in working order. The Fire suppression system was activated twice during January due to water found in the pipes. The pipes were drained and a pressure sensor and gauge were replaced.

Strategic Planning: A request has been made to the Friends asking the group to consider helping to offer coffee in the library, operate the machine and collect money for the beverages. The subscription to Global Road Warrior has been discontinued

Outreach: A Milford High School teacher shared her thoughts on returning student library materials on a timely basis due to the number of students absent with Covid.

NEW BUSINESS

Library Network: TLN warns that First Amendment Audits are becoming more common. The Library has a policy that outlines appropriate behavior and limits use of the library to those who follow the behavior policies.

Late Mail: Discussed alternate ways to pay bills in light of some payments and bills arriving late.

Personnel: Many staff members have been absent due to illness (fortunately none tested positive for Covid). K. Mintus has agreed to be the Interim Head of Circulation. A position for a part-time clerk in circulation has been posted. The pay scale for this position needs to be adjusted to attract applicants. Discussed increasing the salary of 4 current circulation staff members by 4%, to bring their salaries up to a fair wage.

Motion: C. Hamill moved and J. Matthews seconded to accept the agreed upon increase in salary for current circulation staff members. Roll call - unanimous vote; motion carried.

Election of Board Officers: The following board officers were elected: President, D. Mecklenborg; Vice-President, K. Polidori; Secretary, C. Dombrowski; Treasurer, C. Hamill. The Finance Committee consists of C. Hamill and J. Matthews.

Wallpaper Project: Discussed need to have wallpaper in the 6 restrooms replaced.

Motion: C. Hamill moved and J. Gaglio seconded to move forward on removing and replacing wallpaper in the restrooms, not to exceed \$10,000. Roll call - unanimous vote; motion carried.

March Board Meeting: The Board Meeting on March 1, 2022 will be held in the Community Room, at 5:30pm.

Public Comment: None

Adjournment: C. Hamill moved and J. Matthews seconded to adjourn. Meeting adjourned at 6: 37 pm.

Respectfully Submitted,

Cindy Dombrowski

Highland Public Library

Director's Report

March 1, 2022

Programs & Reference							
Feb. Programs #							
39							
15							
36							
90 198							
9							

Reference

Adult & Teen728Youth345Total1,073Last Month864

People Count

February 3,189 January: 3,366 White Lake closed part of January.

Public Computer Usage

Computers							
Adult	207						
Teen	3						
Youth	22						
AWE ABCMouse	392 5						
Wireless Us	age 549						

MAP Passes

MAP Passes 7 families Most popular: SEA LIFE Aquarium Kensington Metropark

irculation	of Physical	Items

December: 4,869	January: 6,231	1 February: 5,530
Books: Adult 1,831 DVD 586		32 Youth 2,193 Board Games 13

Interlibrary Loan:

Other TLN Library material to Highland: 1,210 Highland Materials to other TLN Libraries: 1,110 Where my patrons circulated: Milford: 385, WhLk 183, Comm 96 MeLCat Interloan Service: 25

	Dig	ital Usage	
ſ	Overdrive	Feb	Jan
	e-books	956	1,113
	e-audiobooks	650	751
	e-magazines	95	145
	New Users	8	37
	Unique Users	379	790
	Hoopla Patron Borrowing	133	131
	Consumer Reports Page Views	358	369
	Mango Languages	24	31
	World Book Student	2	4
	Brainfuse	1	3
- L			

Library Happenings

- After installing air purification system and improving air quality we were pleased when a patron told us they used a CO2 sensor to test our air quality and found it to be "excellent".
- We have been unable to make our usual school visits but staff have been delivering books to Milford High School and sending newsletters to teachers to promote our resources.
- Our restrooms have had the wallpaper replaced and are looking much better.
- We have a new clerk in our circulation department, we are now almost fully staffed.
- Our library was the focus of a First Amendment Audit. Staff were prepared and did a great job promoting our library.



2022 MONTHLY ACTIVITY REPORT HIGHLAND TOWNSHIP

	<u>JAN</u>	FEB	MAR	<u>APR</u>	MAY	<u>JUN</u>	<u>JUL</u>	AUG	<u>SEPT</u>	<u>OCT</u>	NOV	DEC	<u>YTD</u>
Calls for Service	1635	1642											3277
Highland D.B.													
Warrants Submitted	5	2											7
Warrants Obtained	3	3											6
Court Appearances	4	3											7
New Cases	18	9											27
Closed Cases	13	8											21
Call Outs	1	4											5
School Liaison													
Incidents / Calls	10	13											23
Special Presentations	6	3											9
Traffic Enforcement													
Citations	108	101											209
Warnings	117	110											227
Substation Activity													
Citizen "walk ins"	7	16											23
Traffic Crashes	40	25											65
Arrests													
Adults	5	10											15
Juveniles	0	0											0

TREASURER'S REPORT February 28, 2022

BANK	FUND	ACCOUNT TYPE	FUND	O/S CHECKS	BANK BALANCE	BANK STATEMENT
CHASE	GENERAL	CHECKING	101	80,854.73	4,035.11 *	732,528.45
CHASE	GENERAL	H.R.A.	101		40,388.26	*In Chase checking account
CHASE	GENERAL	F.S.A CHECKING	101		8,494.07	
CHASE	GENERAL	CHECKING (SAVINGS)	101		589,719.05 *	
CHASE CHASE	FIRE OPERATING	MONEY MARKET MONEY MARKET	206		72,674.14	CHASE
CHASE	ROAD HAUL ROUTE	MONEY MARKET	203 203		<u>1,146.60</u> 272,529.61	3,299,571.52
CHASE	POLICE	MONEY MARKET	203		272,529.01	COMERICA
CHASE	REFUSE	MONEY MARKET	207		948,965.97	709,140.83
CHASE	HAAC	CHECKING	702		16,933.47 *	FLAGSTAR
CHASE	DDA	MONEY MARKET	494		24,256.83	5,227,206.66
CHASE	WATERMAIN	CHECKING	591		40,986.09 *	HVSB
CHASE	DUCK LAKE IMP. BOARD	MONEY MARKET	764		415,107.95	1,033,297.70
CHASE	HIGHLAND LAKE IMP BRD	MONEY MARKET	765		79,278.45	LEVEL ONE
CHASE	TAGGETT LK IMP BRD	MONEY MARKET	766		83,595.33	904,145.95
CHASE	KELLOGG LK IMP BRD	MONEY MARKET	767		56,011.60	LPL FINANCIAL
CHASE	CHARLICK LK IMP BRD	MONEY MARKET	768		63,321.23	896,663.18
CHASE	WOODRUFF LK IMP BRD	MONEY MARKET	769		59,310.79	MI CLASS 4.712.791.41
CHASE CHASE	WHITE LK IMP BRD TOMAHAWK LK IMP BRD	MONEY MARKET MONEY MARKET	770 771		<u>207,506.22</u> 4,699.87	4,712,791.41 OAKLAND COUNTY
CHASE	GOURD LK IMP BRD	MONEY MARKET	773		3.182.91	5,114,692.95
CHASE	PENINSULA LAKE	MONEY MARKET	774		10,858.54	CIBC
CHASE	LOWER PETTIBONE LAKE	MONEY MARKET	775		10,321.57	2,214,863.77
CHASE	DUNLEAVY LEONARD	MONEY MARKET	776		15,209.30	TCF BANK
COMERICA	CAPITAL IMP.	PBMM	401		382,764.76	215,402.05
COMERICA	CAPITAL IMP.	JFUND	401		111,345.09	TOTAL
COMERICA	GENERAL	JFUND	101		215,030.98	24,327,776.02
FLAGSTAR	PERPETUAL FUND	CD	101		1,108.20	
FLAGSTAR	GENERAL	CD	101		417,283.88	
FLAGSTAR	POLICE	CD	207		308,755.92	
FLAGSTAR	CAPITAL IMP.	SAVINGS	401		264,287.98	
FLAGSTAR	DDA	SAVINGS	494		443,353.25	
FLAGSTAR	FIRE	SAVINGS	206		821,657.09	
FLAGSTAR FLAGSTAR	FIRE CAPITAL GENERAL	SAVINGS SAVINGS	402 101		<u>624,940.50</u> 317,763.19	Flagstar Bank Statement
FLAGSTAR	CURRENT TAX	CHECKING	703	93.87	251,931.03	252,024.90
FLAGSTAR	POLICE	SAVINGS	207	33.07	1,776,125.62	232,024.90
HVSB	FIRE	CD	206		267,372.46	
HVSB	GENERAL	CD	101		221,502.09	Respectfully submitted,
HVSB	HAUL ROUTE	CD	203		278,067.34	Jennifer Frederick, Treasurer
HVSB	POLICE	CD	207		266,355.81	
LEVEL ONE	FIRE	CD	206		105,568.47	
LEVEL ONE	POLICE	CD	207		264,204.83	
LEVEL ONE	CAPITAL IMP.	CD	401		268,741.77	
	FIRE CAPITAL		402		265,630.88	
LPL FINANCIAL	POST EMPLOYEE BENEFITS		737		877,103.17	
LPL FINANCIAL MI CLASS	POST EMPLOYEE BENEFITS CAPITAL IMP.	INVESTMENT POOL INVESTMENT POOL	737 401	+ +	<u>19,560.01</u> 3,588,743.53	
MI CLASS	FIRE HALL CONSTRUCTION	INVESTMENT POOL	401		108,391.88	
MICLASS	POLICE	INVESTMENT POOL	207		93,929.42	
MI CLASS	ROAD	INVESTMENT POOL	203		30,780.40	
MICLASS	STATE SHARED REV	INVESTMENT POOL	101		890,946.18	
OAKLAND CO	FIRE	INVESTMENT POOL	206		847,892.09	
OAKLAND CO	FIRE CAPITAL	INVESTMENT POOL	402		2,426,819.81	
OAKLAND CO	GENERAL	INVESTMENT POOL	101		775,638.55	
OAKLAND CO	POLICE	INVESTMENT POOL	207		907,569.11	
OAKLAND CO	REFUSE	INVESTMENT POOL	227		156,773.39	
CIBC	GENERAL	CD	101		261,711.17	
CIBC	FIRE	CD	206	├ ──── │	165,918.61	
CIBC	POLICE	CD	207	├	740,683.18	
CIBC	CAPITAL IMP.	CD	401	<u>├</u> ────┤	726,936.88 319,613.93	
CIRC						
CIBC TCF BANK	ESCROW GENERAL	CD CD	<u>101</u> 101		215,402.05	

KEG 3/15/2022

	BANK/GL REC. SORTED BY		FUND					
	February 28, 2022				LEDGER	BANK	FUND	FUND
BANK	FUND	ACCOUNT TYPE	FUND	DIFFERENCE	BALANCE	BALANCE	TOTAL	NUMBER
CHASE	GENERAL	CHECKING	101			4,035.11		
CHASE	GENERAL	H.R.A. CHECKING	101			40,388.26		
CHASE	GENERAL	F.S.A. CHECKING	101			8,494.07		
CHASE	GENERAL	CHECKING (SAVINGS)	101			589,719.05		
COMERICA	GENERAL	JFUND	101			215,030.98		
FLAGSTAR	GENERAL	MAX SAVINGS	101			317,763.19		
HVSB	GENERAL	CD	101			221,502.09		
OAKLAND CO	GENERAL	INVESTMENT POOL	101			775,638.55		
CIBC	GENERAL	CD	101			261,711.17		
CIBC	GENERAL - ESCROW	CD	101			319,613.93		
TCF BANK	GENERAL	CD	101			215,402.05		
FLAGSTAR	GENERAL	CD	101			417,283.88		
FLAGSTAR	PERPETUAL FUND	CD	101			1,108.20		
MBIA	STATE SHARED REV	INVESTMENT POOL	101	603.31	4,278,033.40	890,946.18	4,278,636.71	101
CHASE	ROAD	SAVINGS	203			1,146.60		
MBIA	ROAD	INVESTMENT POOL	203			30,780.40		
CHASE	HAUL ROUTE	SAVINGS	203			272,529.61		
HVSB	HAUL ROUTE	CD	203	0.00	582,523.95	278,067.34	582,523.95	5 201
FLAGSTAR	FIRE	MAX SAVINGS	206			821,657.09		
HVSB	FIRE	CD	206			267,372.46		
LEVEL ONE	FIRE	CD	206			105,568.47		
OAKLAND CO	FIRE	INVESTMENT POOL	206			847,892.09		
CIBC	FIRE	CD	206			165,918.61		
CHASE	FIRE	SAVINGS	206	-1,831.31	2,282,914.17	72,674.14	2,281,082.86	206
CHASE	POLICE	SAVINGS	207			271,038.56		
FLAGSTAR	POLICE	MAX SAVINGS	207			1,776,125.62		
FLAGSTAR	POLICE	CD	207			308,755.92		
HVSB	POLICE	CD	207			266,355.81		
LEVEL ONE	POLICE	CD	207			264,204.83		
MBIA	POLICE	INVESTMENT POOL	207			93,929.42		
OAKLAND CO	POLICE	INVESTMENT POOL	207			907,569.11		
CIBC	POLICE	CD	207	0.00	4,628,662.45	740,683.18	4,628,662.45	5 207
LPL FINANCIAL	POST EMPLOYEE BENEFITS	CASH ACCOUNT	737			877,103.17		
LPL FINANCIAL	POST EMPLOYEE BENEFITS	BOND	737	0.00	896,663.18	19,560.01	896,663.18	3 211
CHASE	REFUSE	SAVINGS	227			948,965.97		
OAKLAND CO	REFUSE	INVESTMENT POOL	227	0.00	1,105,739.36	156,773.39	1,105,739.36	6 226
CHASE	HAAC	CHECKING	702	0.00	16,933.47	16,933.47	16,933.47	

COMERICA	CAPITAL IMP.	PBMM	401			382,764.76		
COMERICA	CAPITAL IMP.	JFUND	401			111,345.09		
FLAGSTAR	CAPITAL IMP.	MAX SAVINGS	401			264,287.98		
MBIA	CAPITAL IMP.	INVESTMENT POOL	401			3,588,743.53		
LEVEL ONE	CAPITAL IMP.	CD	401			268,741.77		
CIBC	CAPITAL IMP.	CD	401		5,342,820.01	726,936.88	5,342,820.01	401
FLAGSTAR	FIRE CAPITAL	MAX SAVINGS	402			624,940.50		
LEVEL ONE	FIRE CAPITAL	CD	402			265,630.88		
MBIA	FIRE CAPITAL	CONSTRUCTION	402			108,391.88		
OAKLAND CO	FIRE CAPITAL	INVESTMENT POOL	402	0.00	3,425,783.07	2,426,819.81	3,425,783.07	402
CHASE	DDA	SAVINGS	494			24,256.83		
FLAGSTAR	DDA	MAX SAVINGS	494	0.00	467,610.08	443,353.25	467,610.08	495
CHASE	WATERMAIN	CHECKING	591	0.00	40,986.09	40,986.09	40,986.09	591
FLAGSTAR	TAX	CHECKING	703	0.00	251,931.03	251,931.03	251,931.03	703
CHASE	DUCK LAKE IMP. BOARD	SAVINGS	764	0.00	415,107.95	415,107.95	415,107.95	704
CHASE	HIGHLAND LAKE IMP BRD	SAVINGS	765	0.00	79,278.45	79,278.45	79,278.45	705
CHASE	TAGGETT LK IMP BRD	SAVINGS	766	0.00	83,595.33	83,595.33	83,595.33	706
CHASE	KELLOGG LK IMP BRD	SAVINGS	767	0.00	56,011.60	56,011.60	56,011.60	707
CHASE	CHARLICK LAKE IMP BRD	SAVINGS	768	0.00	63,321.23	63,321.23	63,321.23	708
CHASE	WOODRUFF LK IMP BRD	SAVINGS	769	0.00	59,310.79	59,310.79	59,310.79	709
CHASE	WHITE LK IMP BRD	SAVINGS	770	0.00	207,506.22	207,506.22	207,506.22	710
CHASE	TOMAHAWK LK IMP BRD	SAVINGS	771	0.00	4,699.87	4,699.87	4,699.87	711
CHASE	GOURD LK IMP BRD	SAVINGS	773	0.00	3,182.91	3,182.91	3,182.91	713
CHASE	PENINSULA LAKE	SAVINGS	774	0.00	10,858.54	10,858.54	10,858.54	714
CHASE	LOWER PETTIBONE	SAVINGS	775	0.00	10,321.57	10,321.57	10,321.57	715
CHASE	DUNLEAVY LEONARD	SAVINGS	776	0.00	15,209.30	15,209.30	15,209.30	716
TOTAL				-1,228.00	24,329,004.02	24,327,776.02	24,327,776.02	
AJL 3/16/2022	Fund 101 - Returned check deducted on 2/28/22	-1,228.00						
	Fund 101/Fund 206 - EMS ACH deposited 2/28/22	1,831.31						
		603.31						

6. Announcements and Information Inquiry

- a) Highland Township Offices will be closed on Good Friday, April 15, 2022.
- b) Highland Community Prayer Breakfast, May 5, 2022, Thrive Church, doors open at 8:00 a.m.
- c) Founders Day Parade and Festivities on Saturday, May 21, 2022, at 10:00 a.m.

7. Public Comment

ORDINANCE NO. 471

CONSUMERSENERGY COMPANY GAS FRANCHISE ORDINANCE

AN ORDINANCE, granting to CONSUMERS ENERGY COMPANY, its successors and assigns, the right and authority to lay, maintain and commercially operate gas lines and facilities including but not limited to mains, pipes, services and on, under, along, and across public places including but not limited to highways, streets, alleys, bridges, and waterways, and to conduct a local gas business in the CHARTER TOWNSHIP OF HIGHLAND, OAKLAND COUNTY, MICHIGAN, for a period of thirty years.

THE CHARTER TOWNSHIP OF HIGHLAND ORDAINS:

SECTION 1. <u>GRANT and TERM</u>. The CHARTER TOWNSHIP OF HIGHLAND, OAKLAND COUNTY, MICHIGAN, ("Township") hereby grants to Consumers Energy Company, its successors and assigns, (hereinafter called "Grantee") the right and authority to lay, maintain and commercially operate gas lines and facilities including but not limited to mains, pipes, services and valves on, under, along, and across public places including but not limited to highways, streets, alleys, bridges, and waterways, and to conduct a local gas business in the CHARTER TOWNSHIP OF HIGHLAND, OAKLAND COUNTY, MICHIGAN, for a period of thirty years ("Franchise").

SECTION 2. <u>CONSIDERATION</u>. In consideration of the rights, power and authority hereby granted, Grantee shall faithfully perform all things required by the terms hereof.

SECTION 3. <u>CONDITIONS</u>.

- (a) No public place used by Grantee shall be obstructed longer than necessary during construction, maintenance or repair, and unless weather or other factors outside of Grantee's control prevent it, shall be promptly restored within a reasonable time to the same order and condition as when work was commenced. If Grantee fails to complete required restoration within the time required, the Township may, after providing Grantee with a ten (10) business day written notice of the Township's intention to do so, perform or secure performance of the required restoration, with the township's actual and reasonable administrative costs and expenses in doing so to be paid by Grantee to the Township within 60 days of the Township's billing or invoice.
- (b) Grantee shall comply with all current and future federal, state and local laws applicable to the installations and business for which this Franchise is granted, provided, however, that nothing herein shall be construed as a waiver by Grantee of any of its existing or future rights under state or federal law. Except for emergencies and service restoration work, Grantee shall not perform work without first securing any applicable governmental permits and approvals required for that work.
- (c) Except as necessary in an emergency or described by Grantee and approved by the City as necessary in an application for and issuance of a permit to perform work, all of Grantees gas lines and related facilities shall be placed in the highways and other public places so as not to interfere with the public's use of highways and other public places. Consumers shall have the right to trim or remove trees if necessary in the conducting of such business.
- (d) Grantee, at its own cost and expense, shall relocate or remove its installations in a public area for which this Franchise is granted, whenever such relocation or removal is required by a Township Board of Trustee's Resolution as being necessary for use of the public area for a public improvement in furtherance of a public purpose of the Township. This provision is not a waiver of Grantee's existing or future rights under state or federal law, and does not restrict or impair Grantee's rights under any applicable laws regarding vacation or relocation of streets.

SECTION4. <u>HOLD HARMLESS</u>. Grantee shall at all times keep and save the Township free and harmless from all loss, costs and expense to which it may be subject by reason of the negligent construction, repair, or maintenance of the lines and related facilities hereby authorized. In case any action is commenced against the Township on account of the permission herein given, Grantee shall, upon notice, defend the Township and its representatives and hold them free and harmless from all loss, costs and damage arising out of such negligent construction, repair or maintenance.

SECTION 5. <u>EXTENSIONS</u>. Grantee shall construct and extend its gas distribution system within said Township, and shall furnish gas service to applicants residing therein in accordance with applicable laws, rules and regulations.

SECTION 6. <u>FRANCHISE NOT EXCLUSIVE</u>. The rights, power and authority herein granted, are not exclusive.

SECTION 7. <u>RATES AND CONDITIONS</u>. Grantee shall be entitled to provide gas service to the inhabitants of the Township at the rates and pursuant to the conditions as approved by the Michigan Public Service Commission. Such rates conditions shall be subject to review and change upon petition to the Michigan Public Service Commission.

SECTION 8. <u>REVOCATION</u>. The franchise granted by this ordinance is subject to revocation upon sixty (60) days written notice by either party. Upon revocation this ordinance shall be considered repealed and of no effect past, present or future.

SECTION 9. <u>MICHIGAN PUBLIC SERVICE COMMISSION JURISDICTION</u>. Grantee shall, as to all other conditions and elements of service not herein fixed, remain subject to the reasonable rules and regulations of the Michigan Public Service Commission or its successors, applicable to gas service in the Township.

SECTION 10. <u>SALE, ASSIGNMENT, AND TRANSFER OF FRANCHISE</u>. Grantee shall not sell, assign, or transfer this Franchise without the written consent of the Township, which shall not be unreasonably withheld.

SECTION 11. <u>PRIOR ORDINANCE</u>. This ordinance is intended to replace the franchise granted to Consumers Power Company as approved by the Township on March 11, 1992, including any amendments.

SECTION 12. <u>EFFECTIVE DATE</u>. This ordinance shall take effect on the Effective Date listed below as long as it is accepted by Grantee in writing. Upon and acceptance and publication of this ordinance, it shall constitute a contract between the Township and Grantee.

I certify that the foregoing Consumers Energy Franchise Ordinance was duly enacted by the Township Board of the CHARTER TOWNSHIP OF HIGHLAND, OAKLAND COUNTY, MICHIGAN, on the _____ day of ______, 2022.

Tami Flowers MiPMC, Township Clerk

Dated: ______, 2022 Introduced: March 7, 2022 Adopted: Published: Effective:



Memorandum

Board of Trustees
Elizabeth J Corwin, PE, AICP Planning Director
March 7, 2022
Z-027 Mantua Properties Rezoning from ARR to R1.5
Vacant Middle Road-122.5 acres
PIN: 11-08-400-004

The case before you is a request for rezoning of a vacant parcel on Middle Road, west of N. Milford Road. The property is 122.5 acres, between Highland, Kellogg and Murray Lakes (known by some as the Kraft property). The property is currently zoned ARR, Agriculture and Rural Residential Zoning District, but the applicant requests rezoning to R-1.5, Single Family Residential Zoning District. The designation for the property is Small to Medium Single Family Residential (Open Space).

The Planning Commission held a public hearing on January 20, 2022. The public hearing was well attended. The unapproved minutes are attached for your consideration. The Planning Commission recommendation is for R-3, Single Family Residential Zoning, which is less dense than the applicant's request, but still consistent with the Master Plan Zoning.

The applicant's stated intent is to develop the property with an open space design, with land divisions rather than a platted subdivision or condominium plan. The applicant believes the denser zoning designation allows him greater flexibility in lot sizes and how to configure his open space. The Planning Commission, of course, must consider all possibilities under any given rezoning, and has noted their facts and findings in their motion of recommendation.

I have included only a proposed ordinance written for R-3 Zoning as recommended. If the Board should decide to consider the requested R-1.5 Zoning instead, the draft ordinance should be amended before introduction this evening, with the intent of adopting the ordinance at a subsequent meeting.

Warm inside. Great outdoors.



CHARTER TOWNSHIP OF HIGHLAND ORDINANCE NO. Z-027

AN ORDINANCE TO AMEND THE CHARTER TOWNSHIP OF HIGHLAND ZONING MAP OF ORDINANCE Z-001 WHOSE SHORT TITLE IS THE ZONING ORDINANCE OF HIGHLAND TOWNSHIP.

THE CHARTER TOWNSHIP OF HIGHLAND ORDAINS:

Section No. 1.

That the Township Zoning Map, Ordinance Z-001 be amended as follows:

That the zoning map of Highland Township, Oakland County, State of Michigan, be changed from ARR, Agriculture and Rural Residential Zoning District to R-3, Single Family-3-acre Zoning District for property described as follows:

T3N, R7E, SEC 8 PART OF SE 1/4 BEG AT SE SEC COR, TH S 89-20-10 W 1576.30 FT, TH N 00-39-50 W 360.00 FT, TH S 89-20-10 W 250 FT, TH S 00-39-50 E 360 FT, TH S 89-20-10 W 867.67 FT, TH N 01-04-10 E 1036.86 FT, TH N 89-06-50 E 990 FT, TH N 01-04-10 E 1634.33 FT, TH N 89-06-50 E 366.10 FT, TH N 89-37-30 E 1335.42 FT, TH S 00-35-20 W 1328.05 FT, TH S 01-26-40 W 1341.65 FT TO BEG EXC THAT PART LYING SLY OF NLY LINE OF MIDDLE RD 122.50 ACRES

Parcel 11-08-400-004

Section No. 2.

All ordinances or parts of ordinances in conflict herewith are repealed only to the extent necessary to give this ordinance full force and effect.

Section 3. Savings Clause

That nothing in this ordinance hereby adopted be construed to affect any just or legal right or remedy of any character nor shall any just or legal right or remedy of any character be lost, impaired or affected by this Ordinance.

Section 4. Severability

The various parts, sections and clauses of this Ordinance are declared to be severable. If any part, sentence, paragraph, section or clause is adjudged unconstitutional or invalid by a court of competent jurisdiction, the remainder of the Ordinance shall not be affected.

Section 5. Adoption

This Zoning Ordinance amendment is hereby declared to have been adopted by the Charter Township of Highland Township Board at a meeting thereof duly called and held on ______, 2022.

Section 6. Effective Date

The effective date of this Ordinance shall be on the 8th day after publication, or a later date as provided in the Michigan Zoning Enabling Act for when a petition for voter referendum on this Ordinance and/or a notice of intent to submit such a petition is timely filed with the Township Clerk.

Rick A. Hamill, Township Supervisor

Tami Flowers MiPMC, Township Clerk

CERTIFICATION OF CLERK

.

I hereby certify that the foregoing is a true and complete copy of a Zoning Ordinance amendment adopted by the Township Board of the Charter Township of Highland on ______ which was a regular meeting. I further certify that at said meeting there were present the following Board members:

I further certify that the adoption of said Zoning Ordinance amendment was moved by Board member ______and supported by Board member ______.

I further certify that the following Board members:

voted for the adoption of said Zoning Ordinance amendment and the following Board members voted against adoption of said Zoning Ordinance amendment:

I hereby certify that said Zoning Ordinance amendment has been recorded in the Ordinance Book in said Charter Township and that such recording has been authorized by the signature of the Township Supervisor and Township Clerk.

Tami Flowers MiPMC, Township Clerk

Planning Commission Public Hearing: Introduction: Adoption: Published: Effective Date: January 20, 2022 February 7, 2022 Supported the motion. Roll Call vote: Tierney-yes; Curtis-yes; Smith-yes: Lewis yes, Green-yes; Heyn-yes; Temple-yes, Proch-yes; Motion passes (6 aye, 6 any).

to the table.

Agenda Item #2

Parcel #	11-08-400-004
Zoning:	ARR. Agricultural and Rural Residential
Address:	Vacant, Middle Road
File#:	RZ 22-01 PH
Request:	Rezoning from ARR to R1.5
Applicant:	Michael Mantua
Owner:	Michael and Jillian Mantua

Mrs. Lewis introduced the request for rezoning of parcel 11-08-400-004, a 120 acre vacant parcel on Middle Road, west of Milford Road. The property is currently zoned ARR, Agriculture and Rural Residential Zoning District. The master land use plan designation is Small and Medium Lot Residential. The applicant is Michael Mantua; the property owners are Michael and Jillian Mantua. The property is surrounded by residentially zoned properties, R-1.5 to the north and east; and R-3 to the south and west. The request is for rezoning from ARR to R-1.5, Single Family Residential. Mrs. Lewis noted that this request is for consideration of density only and will not address site plan issues or road layout.

The applicant, Michael Mantua explained that his request is for rezoning to allow 1.5 acre lots, which is consistent with surrounding properties. He has proposed to develop the site in a manner consistent with the surrounding area and with the Master Plan. His goal is to balance reasonable and responsible development with preservation of the natural features. He and his family plan to live on the property.

Mr. Green opened the public comment period at 7:45 p.m.

Lynn Domeier, 255 Middle Road asked for clarification of what would be discussed. Her concern was how many homes the property could support and whether the public could comment in the future when a specific site plan is presented. She noted that there have been at least two major accidents on Middle Road in the last twenty years that she was aware of, including a fatality.

Jeff Stoner 4787 Mallards Landing was concerned about the use of the northeast corner of the property, which is adjacent to Mallards Landing. He hoped to see specific plans for use of that corner.

Art Smith, 4769 Mallards Landing noted that his Homeowners Association had been approached to request access to Mallards Landing. He was concerned that 120 acres could result in 40 to 80 homes, which could double the traffic in his subdivision, which has private roads, maintained by the residents. He thought his neighbors were not so opposed to the idea of a subdivision on the land so much as to the access of new traffic to their private roads.

Robert McClive, 4679 Mallards Landing asked if the new subdivision would be served by septic systems and private wells and asked if the lot size was adequate. Mr. Charlick explained that the

minimum lot size for well and septic in Oakland County is 1.0 acre, free of wetlands and unbuildable areas. The Township Zoning Ordinance requires a minimum lot size of 1.5 acres. The County has more stringent requirements today than 30 years ago when Mallards Landing was developed. Mr. Green noted that there are also environmental rules about runoff and drainage, which explains the difference between the Township and County lot sizes and must be considered when determining how many homesites a property can support. He noted that the Master Plan has been for small to medium lot residential for many years. Mr. McClive noted his major concern was about the amount of traffic that might be directed his subdivision.

Lisa Stoner, 4787 Mallards Landing urged the Planning Commission to deny the request since the applicant would be afforded a reasonable use of the property under the current zoning.

Mike Howard, 2424 Lynch Drive owns a parcel since 1988 that fronts the lake. He is concerned about the traffic changing the character of the area. He believes that the stream of vehicles coming to and from the area from urban areas for work will impact the quiet enjoyment of his property.

Sarah Rollins 4500 Teal Court asked if the public would get an opportunity to respond to a specific plan. Ms. Corwin explained that would depend upon the process. A land division with a few homes accessed from a single road might be accomplished under the land division act, which requires no approvals from the Planning Commission or Board of Trustees. If an applicant seeks more homes, or variances from the typical lot sizes envisioned in the zoning ordinance, we would be looking at a subdivision or condominium procedure and perhaps Special Land Use approvals which would require public hearings with public notice. Mr. Charlick noted also that this first step was just a recommendation to the Board, not the final decision. Mr. Tierney suggested that the neighbors would have to watch agendas, since not all processes would require public notice.

Jackie Smith, 4769 Mallards Landing asked if the property owners could access the road without Mallards Landing Homeowner's Association (HAO) consent. Mr. Beach explained that this is a legal matter that goes back to an examination of deeds. He asked the Mantua's if they knew if there was a legal right to access. They did not know, which is why they approached the HOA Board. They said "no", so the Mantuas are proceeding without the street connection.

An unidentified member of the public spoke up saying that this increases the concern that all the traffic goes out to Middle Road, with the dangerous curves and speeding traffic.

Mr. Beach explained that the road access is governed by the Road Commission for Oakland County (RCOC). The Planning Commission cannot speculate as to where the RCOC might approve access, or whether the septic systems would be approved.

John Henning, 4255 Mallards Landing agreed with other speakers about their concerns and added that if there was an assurance that there would never be a connection to Mallards Landing, many of those speaking would not comment further.

Edward Potts, 1650 Middle was concerned for the beauty of the lake and the rural nature if more homes were added to the lakeshore.

Lynn Hansford, 1528 Middle is concerned on the impact on the lakes due to the fertilizer and runoff from development.

Mr. Green asked what agencies would oversee the protection of the lake. Ms. Corwin explained that two agencies would be involved—the office of the Oakland County Water Resources Commissioner would oversee sedimentation and soil erosion control, and the Michigan Department of Energy, Great Lakes and Environment (MEGLE) would oversee any construction within the actual water body. Ms. Hanford explained that the Kellogg Lake Association holds a permit for weed control in the lake.

John Dron, 1462 Middle explained that he had approached the Township three years ago and was told the Master Plan called for five acre parcels and that there would be a requirement for paved streets and all that goes with a modern subdivision. He believed that people bought in this area with the expectation that the land would remain zoned for 5 acre parcels. Mr. Beach corrected the record noting that the zoning is for 5 acre lots. The Master Land Use Plan designates small to medium lot residential lots and has for over 20 years, meaning density ranging from one home per 1.5 acres to one home per 3.0 acres.

Scott Johnson, 4280 Mallards Landing asked if the minimum lot size was currently 5.0 acres and if the request was for 1.5 acre lots. Ms. Corwin noted that we need to be careful to differentiate between density and minimum lot size. An area with a density of 1.5 acres per home might see much smaller lots with a portion of the property set aside in open space, due to the clustering of parcels as authorized under state law. Mr. Johnson asked about the lot width under R-1.5 acres, which Ms. Corwin responded 150 feet of frontage, except if developed under cluster zoning, the lot width could be smaller. Mr. Johnson asked if there could be a boat launch or large number of lots crammed onto the lakeside. Ms. Corwin noted we had a lake access ordinance that limited the number of docks and prohibited "key hole". Mr. Green noted that the character of the water's edge on the west side of Kellogg Lake does not lend itself to docks since it was shallow and reedy.

Adam Ward, 3235 Clyde noted his concern about the rural character of the community. Like others, he would like to see the area maintained as rural, agricultural farmland. His family has lived in Highland since the 1850's, and strive to maintain the rural nature.

Sam Baillo, 4838 Pintail was concerned about the potential impacts that the clustering might bring if many homes were clustered on the lake.

Rick McCleallan, 2585 Middle noted that if the applicant was only interested in developing 16 or 17 homesites, he could accomplish that with five acre zoning. He was concerned with the Pandora's box that would be opened if greater density were granted.

Angela Beckman, 4107 Taggett Lake Dr is concerned about water quality. The difference of the impact of 24 homes on 5 acre lots as currently zoned or 80 homes on 1.5 acre homes per the proposed zoning is significant due to increased use of fertilizer and runoff to the lakes. The lakes already experience algae blooms even with water treatment programs.

Josh Stanford, 3531 Taggett Lake Court, located immediately east of the subject parcel across the lake. He is concerned about the visual impact of the homes developed across the lake from his home. He is concerned the lake will become unusable as more nutrients impact the water quality, that the lake will become more of a puddle and property values will drop.

Jill Mantua noted that most of the speakers this evening live on 1.5 acre parcels or smaller, and that as property owners, their desire is to develop homesites that are consistent with the existing development patterns.

Vickie Jeanette, 1540 Middle noted that she lives on 2.69 acres, and that not everyone here lives in Mallards Landing. She is opposed to rezoning.

Sook Chin, 4591 Mallards Landing, noted that 1.5 acre parcels seems too small in an area with no municipal water and septic systems and she is concerned about contamination.

Ms. Corwin read an email from Kristin Powers, opposed to rezoning, noting concerns about wildlife habitat.

Mr. Green closed the public hearing at 8:37 p.m.

Mr. Charlick noted that his family also has a long history in Highland Township and has witnessed Highland Township develop to where we are today. This hearing is the first step in a rigorous review by many agencies. He believed the request is consistent with development patterns and that the homes in Mallards Landing are on property that was once vacant acreage, and their neighbors were also concerned about impacts that the Mallards Landing homes would bring.

Mr. Tierney noted that this parcel is not surrounded only by 1.5 acre parcels. The property to the north includes the park, and there are many large acreage parcels on the west and south. He also noted the Township needs to consider the traffic volumes on Middle Road.

Mr. Beach agreed with many of Mr. Charlick's observations about development over time; but noting that the Master Plan has called for small to medium lots for at least 20 years. His concern was that at 1.5 acre density, clustering could allow for a very dense development on the lake front at Middle, that the northeast corner of the property is nearly inaccessible given the cost and difficulty of crossing the narrow strip of land connecting it to the remainder of the site.

He believed three acre zoning would be more appropriate. The lots directly across the site on Middle are consistent with three acre parcel zoning and on the western extremity are even larger. The park is also a factor. He was concerned about the visual and environmental effects of clustered development.

He is concerned about the local burden placed on the Township Park as neighbors mow back further and further and encroach on the park.

Under three acre zoning, the applicant could still design a cluster development. He noted that ordinances limit the number of lots to 40 homes before the developer would have to invest in a community well.

Mr. Temple noted that the topography dictates that the number of lots will not be what the public fears. Three acre lots would be appropriate given the master plan and the capacity of the parcel.

Mr. Curtis also is in favor of three acre zoning, which limits the potential for the traffic.

Mr. Green would like to see a future trail connection across the property to join Mallards Landing/Taggett Lake to the park.

Mr. Beach moved to recommend rezoning of parcel11-08-400-004, vacant 120 acre parcel on Middle Road, from ARR, Agricultural and Rural Residential to R-3, Single Family Residential-3 acre minimum lot. This recommendation is supported by the following facts and findings:

 The 120 acre-parcel straddles a narrow isthmus between Murray and Kellogg Lakes; 2) the property is master planned for small lots (1.5 acres as requested) to medium lots; 3) This is a transitional parcel with larger lots to the west and south and smaller lots to the northeast; 4) the Township park lies along the western border; 5) the unusual configuration of the parcel and presence of the lake could render a smaller lot clustered development to be more impactive. The motion was supported by Mr. Temple. Roll Call vote: Tierney-yes; Curtis-yes; Smith-yes; Lewis-no; Green-yes; Heyn-no; Temple-yes; Beach-yes; Charlick-yes. Motion passes (7 aye,2 nay). The recommendation is for 3 acre zoning.

Agenda Item #3:	ext August
	- Section 4.07 (Multiple Family RM)
	- Section 6.03.D and E (URSA Township Board Review)
	 Section 8.02.G (Generators) Section 9.02.D (LV Lake and Village Residential "strict)
	- Section 9.03.D (Multiple Family Schedule of Legulations
	Chart)

Ms. Corwin explained the changes that were included in this draft of the proposed text amendments, based on the discussion of the December 2, 2021 Planning Commission meeting.

Ms. Corwin offered as a solution to the concerc that are allowance of single family detached dwelling units in the RM Zoning District mick read to many "small lot" subdivisions, rather than to true multiple family developments. Care has included a restriction that no more than four separate parcels for single family awelling units could be created from one parent parcel in existence today. If we have detached dwelling units were part of a larger development under single owner tany, such as a cluster of cottages for rent, or as one element or a cultiple-factor become development (such as assisted living continuum of care scenarios) such restriction would not apply.

Ms. Corwin went on to explain the other provisions for those who were not present at the December 2, 2021 meeting, such as the change to align the zoning ordinance with building code requirements for generator placement; the rationale for calculating water front setbleks and elimination of the puelt potice requirements for a special use approval by the a ownship Board of Trustees.

Mr. Green opened the public hearing at 9:07 p.m.

Ms. Angela Buckman expressed concern that the requirement for a public notice in the newspaper would be dropped, since that is how she let als of issues such as the rezoning consideral previously. Ms. Corwin explained that the public notice would occur at the Planning commission rever, our mat by allowing the applicant to advance quickly to the Board of Trustees meeting, we would benefit both the applicant and the public by arriving at a timely decision. She



Memorandum

To:	Planning Commission Members
From:	Joseph Blair; Planning Consultant
Date:	December 21, 2021
Re:	Rezoning request from ARR Agricultural and Rural Residential, to R1.5 Residential 1.5 Acres Applicant: Michael Mantua Vacant Parcel PIN 11-08-400-004

The attached materials support an application for rezoning property on Middle Road. The applicant is Michael Mantua; the property owners are Michael and Jillian Mantua.

Staff has included excerpts of the aerial photograph of the general vicinity, the zoning map and Master Plan Future Land Use map. The land the applicant has identified for their rezoning request has been mapped as Medium and Small Lot Residential (1.5 to 3 acre min. lot size) in the Master Land Use Plan. Property in the immediate vicinity is currently zoned ARR Agricultural and Rural Residential (to the west and south), R3 Residential 3 Acre (to the south-west and south-east), R1.5 Residential 1.5 Acre (to the north-east and south-east), and LV Lakes and Villages (to the south-west).

Warm inside. Great outdoors.



Highland Township	☐ Site Plan Review Rezoning ☐ Use Requiring Special Approval ☐ Land Division ☐ Land Division & Combination ☐ Road Profile ☐ Other
PLAN REVIEW	WAPPLICATION
Date filed: 12.14. 7021 Eee: 760.00	Street, Highland Michigan 48357 (248) 887-3791 Ext. 2
Date filed: 12.14.2021 Fee: 750.00 E Mother 1.053409 NOTICE TO APPI	SCROW: Case Number: LICANT AND OWNER
BOTH ARE RESPONSIBLE FOR ALL APPLICATION A	HORIZES THE TOWNSHIP TO PLACE A SIGN ON THE
INITIAL REVIEW: 3 HARD COPIES	OPIES OF PLANS OF PLANS AND .PDF COPY OF PLANS UBJECT TO CONDITIONS: 5 COPIES AND .PDF COPY
APPLICANT AND PROPE	RTY OWNER INFORMATION
Applicant: Michael Mantha	-
Phone: 247-202-69 11	Email: Mikenantua 6 cmail. 6 m shland <u>NI 49357</u> City) (State) (Zip)
Address: 2591 DVerDrock Hi (Street)	shland MI 49357 Lity) (State) (Zin)
Property Owner:	
Address:	
(Street) (0	City) (State) (Zip)
PROPERTY	INFORMATION
Lot Width: Lot Depth:	
Tax Identification Number(s) (Sidwell): H-11-09	400.604
PROJECT I	NFORMATION
Decision Milli A	
Existing Use: Vacant land	
Proposed Use: Parcel Sylits	Proposed Zoning: B-1 Rin-
APPLICANT	<u>OWNER</u>
SIGNATURE:	SIGNATURE:
NAME: Michael Mantin	NAME: Michael Mantha
On the 14 day of Dec 2021 before me, a Notary Public,	On the 14 day of DeC 2021 before me, a Notary Public,
personally appeared the above named person whose signature appears above, and who executed the foregoing instrument, and	personally appeared the above named person whose signature appears above, and who executed the foregoing instrument, and
he/she acknowledged to me that he/she executed the same. JENNIFER BOSH	he/she acknowledged to mg that he/she executed the same
State Of Michigan County Of Oakland COUNTY OF OAKLAND	State Of Michigan
Notary Public: My Commission Expires June 16, 2025 Acting in the County of Oakland	My Commission Expires June 16 2025
There will be the	Notary Public: A A Acting in the County of Oakland

• If there are Co-Applicants and/or Co-Owners associated with this property(ies) to be acted upon, please submit a Notarized Co-Applicant's and/or Co-owner's "Interest in Property Certificate" with this application. The person signing this cover sheet will be considered the official designee for the group and all correspondence will be addressed to this person.

• A notarized letter giving the Applicant authorization to represent the Owner is also permitted in lieu of a signature on this application. The person signing this cover sheet, however, will be considered the official designee for the Owner and all correspondence will be addressed to this person. Rev. - 02/03/2021

-



PUBLIC HEARING CHARTER TOWNSHIP OF HIGHLAND PLANNING COMMISSION January 20, 2022 7:30 P.M.

NOTICE IS HEREBY GIVEN that a public hearing will be held at the Fire Station No. 1, Training Room, 1600 W Highland Road on Thursday, January 20, 2022, at 7:30 p.m.

Notice is further given that during the current state of emergency regarding the COVID-19 virus, we encourage all interested parties to consider remote means of reviewing the request and offering comment through the internet or mail. The application may be viewed at http://highlandtwp.net under the Planning Commission e-packet tab. Comment may be submitted to <u>planning@highlandtwp.org</u>, mailed to the Township offices or dropped in our secure drop box at the temporary Township Offices. 250 W. Livingston Road. If you have any questions, please call 248-887-3791, ext. 2.

TO CONSIDER:

A request for rezoning submitted by Michael and Jillian Mantua, owners.

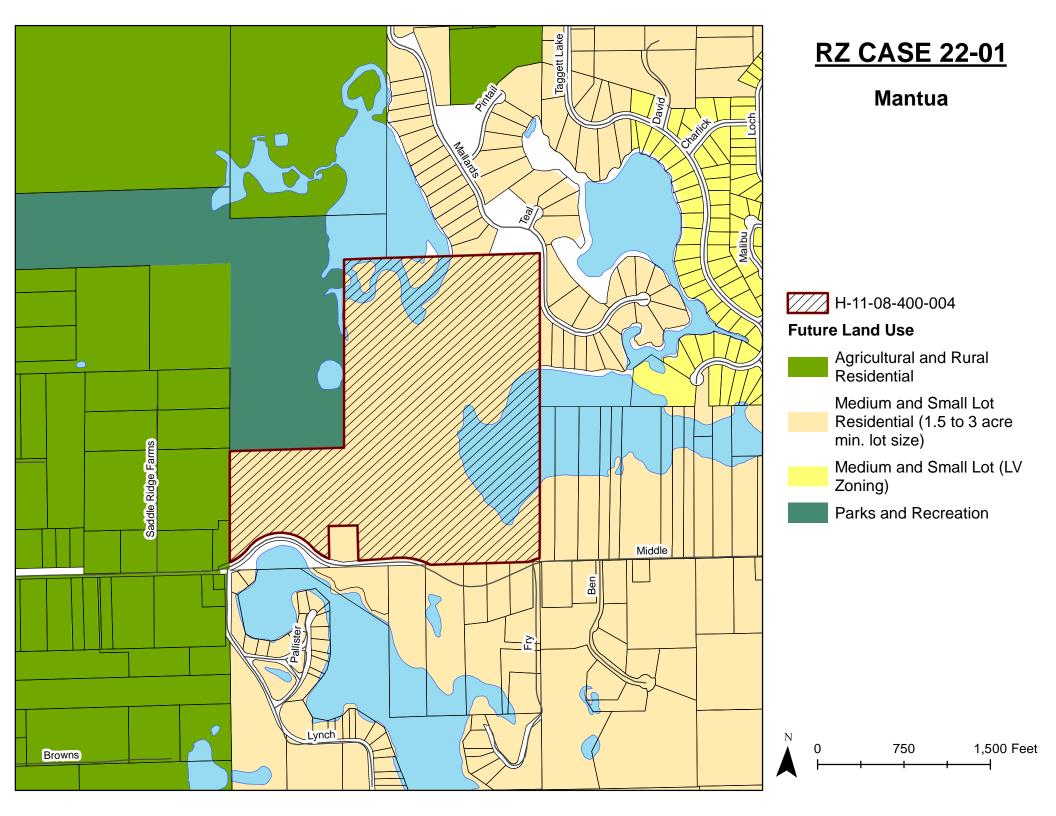
FROM: ARR – Agriculture Rural Residential (minimum lot size 5 acres)

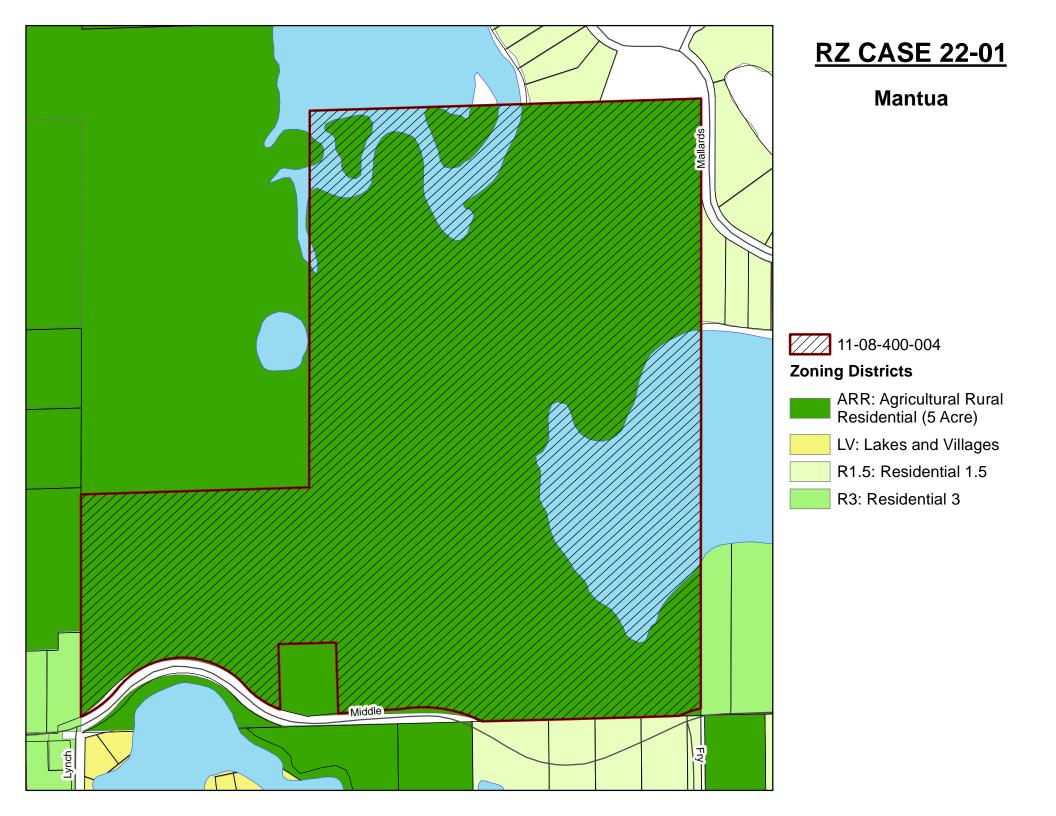
TO: R1.5 - Single Family Residential (minimum lot size 1.5 acre)

LOCATION: Parcel #11-08-400-004, vacant property on the north side of Middle Road, ¹/₂ mile west of Milford Road, and ¹/₄ mile east of N. Hickory Ridge Road.

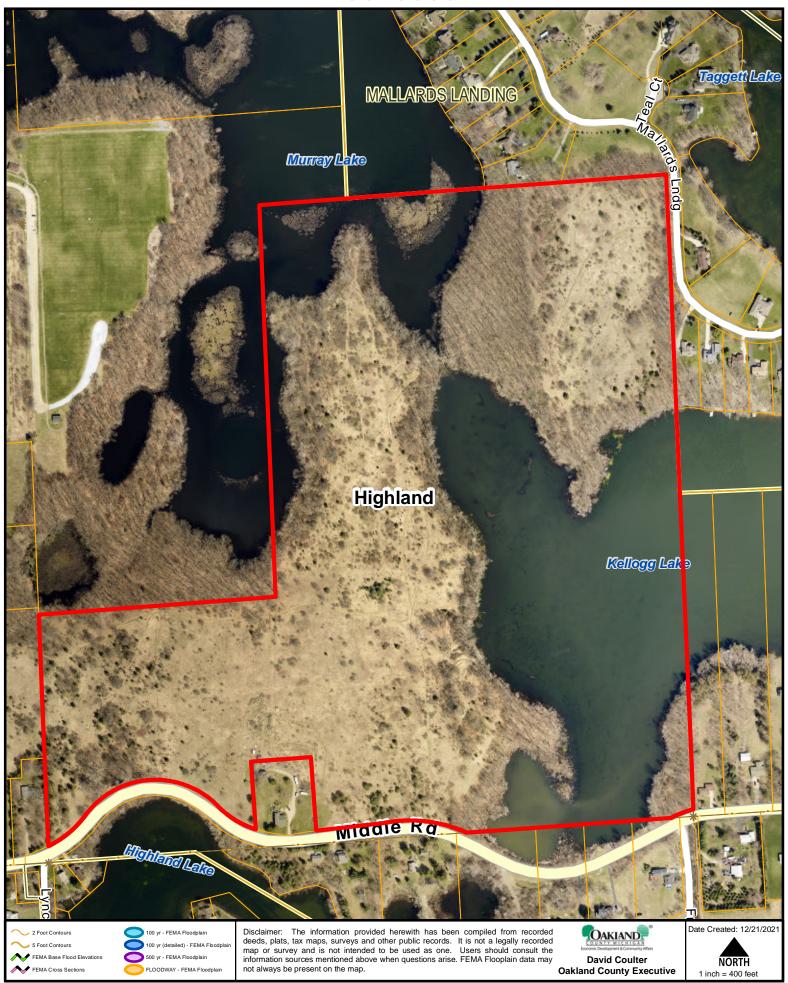


Scott Green, Chairman Highland Township Planning Commission





1108400004



INTEREST IN PROPERTY CERTIFICATE

I certify that I also have interest in the following property (ies):	
Sidwell Number: $11 - 08 - 400 - 004$	
Legal Description:	
I am a Co-Applicant Co-Owner	
Name: Jillian Mantua	
Address: 2591 Overbrook, Highland, M. 48	1357
Phone No.: <u>248-709-7993</u> Signature: XIIII MUUTUR	
Signature: Xellen Mentre	
Date: $(2 \rightarrow -20 \rightarrow -1)$	
State of: MI	
County of: OAKLAND	
On the <u>20</u> day of <u>December</u> , 20 <u>21</u> , before me, a Notary personally appeared the above named person whose signature appears above who executed the foregoing instrument, and <u>AE</u> acknowledged to mean the executed the same.	ve, and

Julie A. Jabul Da Notary Public:

My commission expires 12-22-21

JULIE A. KABALKA NOTARY PUBLIC - STATE OF MICHIGAN COUNTY OF OAKLAND My Commission Expires Dec. 22, 2021 Acting in the County of Oakland

, 12:13 PM	Full Sea	
recorded LIE OAKLAND COUNTY TREASURERS CERTIFIC REBY CERTIFY that there are no TAX LIENS or TIT all TAXES on same are paid for five years previo a of this instrument as appears by the records in ept as stated. lewed By: MIT Sep 27, 2021 00_E-FILESec. 135, Act 206, 11 ROBERT WITTENBER Not Examined	FLES In description outs to the a the office. 893 as amended	0230668 LIBER 56911 PAGE 432 \$21.00 DEED - COMBINED \$4.00 REMONUMENTATION \$5.00 AUTOMATION \$5,031.00 TRANSFER TX COMBINED 09/27/2021 07:43:28 PM RECEIPT# 181843 PAID RECORDED - Oakland County, MI Lisa Brown, Clerk/Register of Deeds
		AKLAND 09/27/2021 181843 AKLAND 09/27/2021
	TRUSTEE'S DE	ED
	TRUSTEE'S DE	ED Corporate (Unplatted Land)
Drafted By: Charles D. Bull Eugene Kraft Revocable Trust date August 26, 1976, as amended 26100 American Dr. #500 Southfield, MI 48034	cc - Return To: Michael Mantua	Corporate

Full Search | Super Index

Know All Persons by These Presents: That Charles D. Bullock, Successor Trustee of the Eugene Kraft Revocable Trust dated August 26, 1976, as amended, pursuant to Oakland County Probate Court File No. 2005-301,616-TV

whose address is 26100 American Dr, #500, Southfield, MI 48034

Convey(s) to Michael Mantua and Jillian Mantua as joint tenants with full right of survivorship whose address is 2591 Overbrook, Highland, MI 48357

the following described premises situated in the Township of Highland, County of Oakland, State of Michigan, to wit:

PARCEL 1:

Part of the Southeast 1/4 of Section 8, Town 3 North, Range 7 East, beginning at the Southeast Section corner; thence South 89 degrees 20 minutes 10 seconds West 1576.30 feet; thence North 00 degrees 39 minutes 50 seconds West 360.00 feet; thence South 89 degrees 20 minutes 10 seconds West 250 feet; thence South 00 degrees 39 minutes 50 seconds East 360 feet; thence South 89 degrees 20 minutes 10 seconds West 867.67 feet; thence North 01 degree 04 minutes 10 seconds East 1036.86 feet; thence North 89 degrees 06 minutes 50 seconds East 990 feet; thence North 01 degree 04 minutes 10 seconds East 1634.33 feet; thence North 89 degrees 06 minutes 50 seconds East 366.10 feet; thence North 89 degrees 37 minutes 30 seconds East 1335.42 feet; thence South 00 degrees 35 minutes 20 seconds West 1328.05 feet; thence South 01 degree 26 minutes 40 seconds West 1341.65 feet to beginning, Except that part lying Southerly of the Northerly line of Middle Road.

PARCEL 2:

That part of the Southeast 1/4 of Section 8, Town 3 North, Range 7 East, lying Southerly of the Southerly line of Middle Road, EXCEPTING THEREFROM any portion within the waters of Highland Lake.

MERICA First American Title Insurance Company

9388141311

First American Title

۰.

LIBER 56911 PAGE 433

More commonly known as: Vacant Middle Road, Highland Township, MI 48412 For the full consideration of: five hundred eighty five thousand Dollars (\$585,000.00)

Subject To:

يحاذ بمحاصفهم والمحاجم و

١٠ (بالعباد المنعم كالمات ال

Existing restrictions of record, easements for public utilities and driveways, and zoning ordinances, if any.

LIBER 56911 PAGE 434

(Attached to and becoming a part of Trustee's Deed dated: September 13, 2021 between Charles D. Bullock, Successor Trustee of the Eugene Kraft Revocable Trust dated August 26, 1976, as amended, pursuant to Oakland County Probate Court File No. 2005-301,616-TV, as Seller(s) and Michael Mantua and Jillian Mantua as joint tenants with full right of survivorship, as Purchaser(s).)

If the property conveyed is unplatted, the following applies:

The grantor grants to the grantee the right to make ____ _ division(s) under section 108 of the land division act, Act No. 288 of the Public Acts of 1967. (If no number is inserted, the right to make divisions stays with the portion of the parent tract retained by the grantor; if all of the parent tract is conveyed, then all division rights are granted.) This property may be located within the vicinity of farmland or a farm operation. Generally accepted agricultural and management practices which may generate noise, dust, odors, and other associated conditions may be used and are protected by the Michigan Right to Farm Act,

Dated this September 13, 2021.

Seller(s):

Charles D. Bullock, Successor Trustee of the Eugene Kraft Revocable Trust dated August 26, 1976, as amended, pursuant to Oakland County Probate Court File No. 2005-301,616-TV

Charles D. Bullock, Successor Trustee

State of Michigan County of OAILLAAD

.

The foregoing instrument was acknowledged before me this September 13, 2021 by Charles D. Bullock, Successor Trustee of the Eugene Kraft Revocable Trust dated August 26, 1976, as amended, pursuant to Oakland County Probate Court File No. 2005-301,616-TV.

Leslie D Haas

Expires 04/27/20 Expires 04/27/2028 Acting in the County of OAKL

Notary Public: Notary County/State: / St. Clair County Acting In: Garland **Commission Expires:** Notary Public of Michigan St Clair County

4-27-2026

میں اور ان



RESOLUTION# 22-06: TO AUTHORIZE WEST NILE VIRUS FUND EXPENSE REIMBURSEMENT REQUEST

At a regular meeting of the Township Board (the "Board") of the Charter Township of Highland, Oakland County, Michigan (the "Township"), held on the 4th day of April, 2022:

Present:

Absent:

The following resolution was moved by _____ and supported by _____:

WHEREAS, upon the recommendation of the Oakland County Board of Commissioners has established a West Nile Virus Fund Program to assist Oakland County cities, villages, and townships in addressing mosquito control activities; and

WHEREAS Oakland County's West Nile Virus Fund Program authorizes Oakland County cities, villages, and townships to apply for reimbursement of eligible expenses incurred in connection with personal mosquito protection measures/activity, mosquito habitat eradication, mosquito larviciding or focused adult mosquito insecticide spraying in designated community green areas; and

WHEREAS the Charter Township of Highland, Oakland County, Michigan has incurred expenses in connection with mosquito control activities believed to be eligible for reimbursement under Oakland County's West Nile Virus Fund Program.

NOW THEREFORE BE IT RESOLVED that this Board authorizes and directs its Supervisor, Rick A. Hamill, as agent for the Township to request reimbursement of eligible mosquito control activity under Oakland County's West Nile Virus Fund Program.

This resolution passed this 4th day of April, 2022 at a regular meeting of the Charter Township of Highland Board. A roll call vote was taken on the foregoing resolution and was as follows:

Yeas: Nays: Abstain:

RESOLUTION DECLARED XXXXX

Rick A. Hamill, Supervisor

Tami Flowers MiPMC, Clerk

I, Tami Flowers, Charter Township of Highland Clerk, do hereby certify that the foregoing is a true and complete copy of a resolution, the original of which is on file in my office, approved by the Charter Township of Highland Board of Trustees at a Regular Meeting thereof held on April 4, 2022.

Tami Flowers MiPMC, Clerk



Memorandum

To: Highland Township Board of TrusteesFrom: Rick A. HamillDate: April 4, 2022Re: Founders Day Parade and Events Road Closures and Use of Park

This request is to accommodate Founders Day Parade and events on Saturday, May 21, 2022 in Downtown Highland.

Consider approving the resolution to close Livingston Road and John Street. Specifically, W. Livingston Road, from M-59 east to N. John Street from 9am – 10:30 am; W. Livingston Road from King east to N. John from 9am – Noon; and the use of the, Annex, Township Hall (old Fire Station 1), and Veterans Park from 9am –4pm.





RESOLUTION #22-07 TO AUTHORIZE THE CLOSURE OF LIVINGSTON ROAD FOR FOUNDERS DAY PARADE AND EVENTS

At a regular public meeting of the Highland Township Board of Trustees, held on Monday, April 4, 2022, at 6:30 p.m., in the Fire Hall No. 1 Training Room:

Present: Rick Hamill, Tami Flowers, Jennifer Frederick, Judy Cooper, Brian Howe, Beth Lewis and Joseph Salvia

Absent: None

The following motion was offered by ______ and seconded by ______:

To approve the request presented by the Highland Township Supervisor, to close Livingston Road for the Founders Day Parade and Events to be held May 21, 2022, as follows:

W. Livingston Road from M-59 to N. John Street – 9:00 a.m. to 10:30 a.m.

W. Livingston Road from King Street to N. John Street – 9:00 a.m. to 12:00 p.m.

with the understanding that Milford Road will remain open, and an emergency access lane will be provided on Livingston for police and fire.

This request also includes the use of the Annex, Township Hall (old Fire Station 1), and Veterans Park from 9:00 a.m. to 4:00 p.m.

This approval is granted through agreement with the Board of County Road Commissioners Oakland County Annual Community Events Permit #61953.

Yeas: Hamill, Flowers, Frederick, Cooper, Howe, Lewis, and Salvia Nays: None Abstain: None

RESOLUTION DECLARED ADOPTED

Rick A. Hamill, Supervisor

Tami Flowers MiPMC, Clerk

I, Tami Flowers, Charter Township of Highland Clerk, do hereby certify that the foregoing is a true and complete copy of a resolution, the original of which is on file in my office, approved by the Charter Township of Highland Board of Trustees at a Regular Meeting thereof held on April 4, 2022.

Tami Flowers MiPMC, Clerk



Memorandum

To: Highland Township Board of TrusteesFrom: Rick A. HamillDate: April 4, 2022Re: Founders Day Parade Signage Request

This request is to accommodate Founders Day Parade and events on Saturday, May 21, 2022 in Downtown Highland.

This request is for a resolution to place 2 (2 sided), 3 ft. tall X 4 ft. wide, coroplast signs within the center median of M59. The signs will be secured with metal fence posts and will include the festival name, date and our website. The signs are labeled on the attached map. The signs would be in place May 6, 2022 through May 22, 2022.



Warm inside. Great outdoors.



RESOLUTION #22-08 TO AUTHORIZE THE PLACEMENT OF SIGNAGE ON M-59 MEDIAN FOR FOUNDERS DAY CELEBRATION

At a regular public meeting of the Highland Township Board of Trustees, held on Monday, April 4, 2022, at 6:30 p.m. in the Highland Fire Station #1 Training Room:

Present: Rick Hamill, Tami Flowers, Jenny Frederick, Judy Cooper, Brian Howe, Beth Lewis, Joseph Salvia Absent: None

The following motion was offered by _____ and seconded by _____:

To approve the request presented by the Highland Township Supervisor to place two, (2 sided) 3' tall x 4' wide coroplast signs secured with metal fence posts within the M-59 median in Highland Township, per the attached diagrams, between the dates of May 6 - 22, 2022 for the purpose of advertising the Founders Day Celebration. Placement will follow MDOT guidelines to maintain clear vision in turnarounds and any other requirements necessary.

This approval is granted through agreement with the Michigan Department of Transportation, Annual Community Events Permit #99023-084365-22-032222.

Yeas:Hamill, Flowers, Frederick, Cooper, Howe, Lewis, and SalviaNays:NoneAbstain:None

RESOLUTION DECLARED APPROVED

Rick A. Hamill, Supervisor

Tami Flowers MiPMC, Clerk

I, Tami Flowers, Charter Township of Highland Clerk, do hereby certify that the foregoing is a true and complete copy of a resolution, the original of which is on file in my office, approved by the Charter Township of Highland Board of Trustees at a Regular Meeting held on April 4, 2022

Tami Flowers MiPMC, Clerk



Memorandum

To: Highland Township Board of Trustees
From: Rick A. Hamill
Date: April 4, 2022
Re: Freedom Work 2022 Lawn Maintenance Agreement

Freedom Work Opportunities has submitted their quote for lawn maintenance for 2022.

The 2022 quote is \$2,927 per month which is 4.98% more than the 2021 cost of \$2,788. Township Purchasing policy allows for a renewal of a service contract if the increase is no more than 5%.

In addition to the existing mowing Huron Valley Youth Baseball Softball League does not have the funds to mow the ball fields this year. Freedom Work has provided a quote to mow the 4 ball fields for \$690.00 per month, April through November. \$690 x 8 months is \$5520. I am requesting the Board waive the Purchasing Policy and approve Freedom Work to provide this service.

Motion to approve the renewal of the Freedom Work mowing agreement April 1, 2022 through November 30, 2022 at the rate of \$2,927 per month.

Motion to waive Board Purchasing policy and to approve the Freedom Work proposal to mow 4 ballfields for \$690 per month for a total of \$5,520.

Warm inside. Great outdoors.



900 Middle Rd. • P.O. Box 656 • Highland, MI 48357-0656 P(248)887-1597 • F(248)887-7990

Customer Lawn Maintenance Agreement

Contact Name: Rick Hamill Highland Township Phone: 248-887-3791 ext.6

This agreement between Freedom Work Opportunities, Inc., (FWO) herein known as the company, and **Highland Township**, herein known as the customer, covers the period of **April 1st 2022 through November 30th 2022**.

The company will provide lawn maintenance at <u>See List on Second Page</u> for the items so requested from the following list entitled List # 1

A crew will be available at least once a week, more often if necessary to ensure the proper completion of your lawn maintenance. The company guarantees proper completion of all jobs and genuinely desires to hear from customer if any problems, misunderstandings, or concerns should arise so that they may be quickly resolved.

LIST # 1 (Please initial services requested)

- X Racking & Bagging of Leaves, Grass or Debris
- X Lawn Cutting
- X Lawn Trimming

Work done outside the scope of the requested services will be quoted on an individual basis for the work being performed.

The cost of these services will be \$2,927.00 per Month

Statements will be sent out at the first of each month for the previous month's services. We request payment be made within 15 days. (Terms: Net 15). Accounts that become delinquent by more than 90 days will result in a suspension of services.

 Customer Name: Highland Township Rick Hamill

 Billing Address: 205 N. John St.
 City: Highland
 State: MI.
 Zip: 48357

 X
 Please check here if Billing Address is not the same as Service Address

 Service Address: Highland Sites (14) listed on second page.

 City: Highland
 State: MI.
 Zip: 48357

 Customer Signature:
 Date:

 FWO Signature:
 Date:

"Empowering adults with disabilities, through compassionate care, while providing FREEDOM to obtain WORK skills and OPPORTUNITIES to feel safe and be valued."

HIGHLAND TOWNSHIP MOWING AGREEMENT APRIL 1st thru NOVEMBER 30th 2022

MORK SITES	Maintonanoo	Mointony Lawn	
	ואומווורבוומוורב	INIAIIILENANCE	SERVICE INCLUDES
Annex 205 W. Livingston	\$35.00	\$141.00	Mowing
Depot Station	\$40.00	\$161.00	Grass Trimming
Duck Lake Park	\$96.00	\$385.00	walks, drives and
Fire Station # 1 Livingston	\$35.00	\$141.00	parking lots.
Fire Station # 2 N. Duck Lk Road	\$40.00	\$161.00	Grass Clippings
Fire Station # 3 Clyde Road	\$44.00	\$177.00	Leaf Debris
Hickory Ridge Park	\$100.00	\$401.00	Trash Debris
Library	\$250.00	\$1,006.00	
N/E Corner M-59 & Milford Rd (Bi-Weekly)	\$30.00	\$60.00	
Police Station	\$27.00	\$109.00	
Veterans Park	\$31.00	\$125.00	
Welcome Sign West M-59 (Bi-Weekly)	\$30.00	\$60.00	
	\$758.00	\$2,927.00	

This quote is for weekly maintenance, any changes to the schedule maintenance would require an update to the bid cost.



900 Middle Rd. • P.O. Box 656 • Highland, MI 48357-0656 P(248)887-1597 • F(248)887-7990

Customer Lawn Maintenance Agreement

Contact Name: Rick Hamill Highland Township Phone: 248-887-3791 ext.6

This agreement between Freedom Work Opportunities, Inc., (FWO) herein known as the company, and **Highland Township**, herein known as the customer, covers the period of **April 1st 2022 through November 30th 2022**.

The company will provide lawn maintenance at **Duck Lake (4) Ball Fields** for the items so requested from the following list entitled List # 1

A crew will be available at least once a week, more often if necessary to ensure the proper completion of your lawn maintenance. The company guarantees proper completion of all jobs and genuinely desires to hear from customer if any problems, misunderstandings, or concerns should arise so that they may be quickly resolved.

LIST # 1 (Please initial services requested)

- X Racking & Bagging of Leaves, Grass or Debris
- X Lawn Cutting
- X Lawn Trimming

Work done outside the scope of the requested services will be quoted on an individual basis for the work being performed.

The cost of these services will be \$690.00 per Month

Statements will be sent out at the first of each month for the previous month's services. We request payment be made within 15 days. (Terms: Net 15). Accounts that become delinquent by more than 90 days will result in a suspension of services.

Customer Name: Highland Township Rick Hamill Billing Address: 205 N. John St. City: Highland State: MI.

Zip: 48357

Please check here if Billing Address is not the same as Service Address

Service Address: 99	9 Duck Lake Rd.			
City: Highland	State: MI.	Zip: <u>48357</u>		
Customer Signa	ture:		Date:	
FWO Signature	:		Date:	

"Empowering adults with disabilities, through compassionate care, while providing FREEDOM to obtain WORK skills and OPPORTUNITIES to feel safe and be valued."



Memorandum

To: Highland Township Board of Trustees From: Rick Hamill Date: 4/4/2022 Re: Approval of Purchase Agreement for property at 146 John St., Highland

Attached is the purchase agreement for property and structures at 146 N. John Street for approval by the board to allow the Supervisor to sign such agreement.

Upon the board's approval, the agreement will be presented to the property owner for their final approval and signatures.

Recommended motion: to approve the Supervisor to sign the purchase agreement for 146 N. John Street, Highland, Michigan.

Warm inside. Great outdoors.



PURCHASE AGREEMENT

BY SIGNING THIS PURCHASE AGREEMENT (Agreement), Nancy C. Jamieson, on behalf of herself and as authorized representative on behalf of The Richard L. Jamieson Estate, whose address is 146 N. John Street, Highland, Michigan 48357 ("Seller"), and the Township of Highland, whose address is 205 N. John Street, Highland, MI 48357 ("Buyer"), agree to sell and purchase the following real estate located in the Township of Highland, Oakland County, Michigan, described as follows:

See Exhibit A, attached

Parcel ID No. 11-27-103-006, more commonly known as 146 N. John Street, Highland, Michigan 48357 (the "Property"). At the closing, Seller shall convey title to the Buyer and Buyer shall pay Two-Hundred Thousand Dollars (\$200,000.00) (the "Purchase Price") to Seller. Buyer shall, however, accept such title subject to the Seller's Life Estate interest as described below, existing building and use restrictions and easements of record, and zoning ordinances, if any, on the following conditions.

CASH SALE

Seller shall convey title to the Property to Buyer by delivery of a warranty deed conveying marketable title (Deed) on tender of the Purchase Price. Payment of the Purchase Price is to be made in cash, bank cashier's check, or wire transfer at the time of closing.

EVIDENCE OF TITLE

As evidence of title, Seller (at Seller's expense) agrees to furnish Buyer within ten (10) days of the Effective Date (as defined below), a commitment for title insurance issued by a reputable title company licensed to do business in the State of Michigan, in good standing (the Title Company), in an amount not less than the Purchase Price and bearing a date later than the acceptance date of this Agreement, with the owner's policy to be issued pursuant to the commitment insuring marketable title (as defined below) to the Property in Buyer.

Seller agrees that the commitment for title insurance and the subsequent policy to be issued shall be *without standard exceptions*, and shall be recertified and updated at the closing of this transaction as of the date of such closing or the most recent date through which the county register of deeds has completed the recording and indexing of real estate instruments and documents in order to eliminate the "gap" period between the date of such title commitment and the closing of this transaction, and that the policy issued will be updated to close any "gap" period between the date of closing and the date of the recording of the deed to Buyer. Seller shall also arrange to provide Buyer with a marked-up commitment for title insurance at the closing of this transaction guaranteeing that title is in the condition required under this paragraph.

Seller shall execute an owner's affidavit and such other documents as the title insurance company or its agent typically requires for the issuance of a policy without standard exceptions;

provided, however, that Buyer shall pay for the cost of any survey required for the deletion of the standard exceptions. For purposes of this Agreement, marketable title shall mean fee simple title free and clear of any and all liens and encumbrances whatsoever, excepting only recorded and enforceable building and use restrictions, public utility easements of record, which shall not constitute title defects or render the title to the Property unmarketable, or any other exception as permitted by the Buyer; provided, however, that Buyer, at Buyer's sole option, may elect to accept title in whatever condition it may be in, notwithstanding such condition would not meet the above definition of "marketable title" and, in such event, marketable title shall mean the condition of title which Buyer has elected to accept.

LIFE ESTATE

Seller Nancy C. Jamieson shall retain for herself, the full use, control and possession of the Property for the remainder of her life, or until she vacates the Property for more than 365 consecutive days. The Seller shall not have the power to sell, mortgage, exchange, or otherwise dispose of the Property. Seller shall not be required to make rental payments to the Buyer for said use of the Property. The interest reserved in this Paragraph is hereinafter referred to as the "Life Estate." The Life Estate is non-transferrable. The Life Estate may be terminated by the death of the Seller, or by the Seller's vacation of the Property for more than 365 consecutive days. Upon termination of the Life Estate, any and all remaining occupants must vacate the Property immediately.

The Seller Nancy C. Jamieson hereby agrees that during the Life Estate, she will do all of the following at her sole cost and expense: (a) keep the Property insured against any and all liability, loss, or damage which may result on or to the Property during Seller's Life Estate in an form and amount acceptable to Buyer; (b) maintain the Property in a clean and orderly manner, including but not limited to lawn maintenance, snow removal and general property upkeep; and (c) keep the Property in substantially the same condition as it was in at the time this Agreement was executed.

TITLE OBJECTIONS

If objection to the title is made in the commitment for title insurance or based on a written opinion of Buyer's attorney that the title is not in the condition required for performance of this Agreement, Seller, at Seller's sole option, shall have fourteen (14) days from the date Seller is notified in writing of the particular defects claimed, either (1) to fulfill the requirements in the commitment or to remedy the title defects set forth in Buyer's attorney's opinion or (2) to refund the deposit in full termination of this Agreement. If Seller is able to comply with such requirements or remedy such defects within the time specified, as evidenced by written notification, revised commitment, or endorsement to commitment, Buyer agrees to complete the sale as provided herein, subject to any other contingency contained in this Agreement. If, after reasonable efforts, Seller is unable to furnish satisfactory title within the time specified, the deposit shall be immediately refunded in full termination of this Agreement, unless Buyer elects to proceed with the sale accepting such title as Seller is able to convey.

EARNEST MONEY DEPOSIT

On the Effective Date (as defined below) of this Agreement, Buyer shall make an earnest money deposit of One Thousand Dollars (\$1,000.00) which shall be held by the Title Company and which shall be applied toward the Purchase Price at closing if the sale is consummated.

TAXES AND PRORATED ITEMS

All taxes and assessments which have become a lien on the land as of the date of closing, including but not limited to delinquent taxes, shall be paid by Seller, except that: (a) all current property taxes shall be prorated and adjusted between Seller and Buyer as of the date of closing on a due-date basis, without regard to lien date, as if paid prospectively (e.g., taxes due July 1 will be treated as if paid for the period July 1 through the following June 30, and taxes due December 1 shall be treated as if paid for the period December 1 through the following November 30); and (b) Buyer shall be responsible for the payment of all property taxes falling due after the date of closing. Capital or lateral charges and special assessments which have become a lien on the Property shall be paid in full by Seller on or before closing. Capital or lateral charges and special assessments which have not become a lien on the Property shall be paid by Buyer either in full at closing, or, if applicable, in installments. Seller shall pay the cost of all utilities and service charges for the entire Property through and including the date of transfer of possession and occupancy to Buyer.

CLOSING

Closing shall take place at the office of the Title Company or at the Buyer's offices. If the closing takes place anywhere other than at the office of the Title Company, Seller shall arrange for a Title Company representative with authority to update and mark up the commitment for title insurance as required under this Agreement to be present at the closing. If title can be conveyed in the condition required under this Agreement and all Buyer's Contingencies have been satisfied or waived, closing shall take place on a date and time as is mutually agreeable to the parties, provided, however, that closing shall occur not later than thirty (30) days after the Effective Date (as defined below). Buyer, in its sole discretion, may extend the closing date as necessary to complete its due diligence with regard to Buyer's Contingencies (as described below). Seller shall provide a complete package of every document to be executed by Buyer to Buyer's attorney at least 48 hours before closing.

PAYMENT OF FEES, CLOSING COSTS, ETC.

Seller and Buyer shall pay equally, all closing fees and all costs associated with recording the required Deed and any loan documents. The parties agree that the Title Company shall prepare the required Deed and closing documents necessary to complete this transaction, that the Title Company shall conduct the closing, and that the cost of same, together with any settlement, document preparation, disbursement fee, shall be borne by the parties, equally. Seller shall also pay the required transfer tax, the cost of an owner's commitment and policy of title insurance, applicable recording fees relative to the discharge of Seller's mortgage, if any. At closing, the parties shall execute closing statements prepared by the Title Company and all income or other tax reporting documents as required by the Title Company.

BUYER'S CONTINGENCIES

Buyer's obligations under this Agreement shall be contingent on the following:

Environmental. Buyer obtaining satisfactory inspections and testing of the Property for radon, asbestos, toxic mold, and/or environmental contamination, including a Phase I Environmental Site Assessment (ESA), Phase II ESA, and if applicable a Baseline Environmental Assessment (BEA) of the Property, by a qualified person acceptable to Buyer, at Buyer's sole option and expense, within one hundred and twenty (120) days after Buyer's receipt of an accepted copy of this Purchase Agreement from Seller. If this inspection or testing shows any type of Environmental Condition, Buyer shall have the option to terminate this Agreement by written notice to Seller at any time within fourteen (14) days after expiration of the one hundred and twenty (120) day inspection period. In such event, upon written notice of same to Seller, Buyer shall be immediately refunded all sums deposited by Buyer hereunder and this Agreement shall be terminated and of no further force and effect. However, Buyer's obligation to purchase any or all of the Property is subject to and contingent upon Buyer's satisfaction that the Property can be feasibly and economically used for the intended uses with any environmental remediation deemed necessary by Buyer, in its sole and absolute discretion.

Nothing contained herein, however, shall be construed to mean the Buyer is indemnifying or otherwise holding Seller harmless from third-party actions or suits in regard to asbestos, toxic mold and/or environmental contamination of the Property or any other matter. When used herein, the term "Property" shall include all aspects of the Property, such as, but not limited to, any buildings on the Property and the soil and groundwater beneath the Property. When used herein, "Environmental Condition" shall mean any condition or conditions affecting or relating to the air, soil, groundwater, or surface water at or about the Property and any failure to comply with governmental requirements, including environmental protection laws, relating to such condition or conditions, which could or does require remediation, including abatement, investigation, containment, or removal and/or which could result in Environmental Claim(s).

If no written objection is made by Buyer within the stated period or if Buyer notifies Seller in writing that the there is no objection, this environmental contingency shall be deemed to be waived by Buyer and the parties shall proceed to closing in accordance with the terms of this Purchase Agreement and Buyer shall be deemed to have purchased the Property in an "AS IS" condition. However, Buyer's obligation to purchase any or all of the Property is subject to and contingent upon Buyer's satisfaction that the Property can be feasibly and economically used for the intended uses with any environmental remediation deemed necessary by Buyer, in its sole and absolute discretion.

To assist in this environmental review, Seller shall provide Buyer with any and all information in its possession regarding the environmental condition of the Property, including any Phase I, Phase II, or BEA information.

Suitability for purpose. At Buyer's sole option and expense, within sixty (60) days after receipt of an accepted copy of this Purchase Agreement from Seller, of satisfactory soil borings and other tests, information, and reports of consultants indicating that the Property is, in the Buyer's sole opinion, suitable for the Buyer's intended use of and improvements to the Property. If Buyer, in Buyer's sole discretion, is not satisfied with the results of such inspections, borings, tests, reports, or other information for any reason, Buyer shall so notify Seller in writing at any time within fourteen (14) days after the expiration of the ninety (90) day inspection period. In the event that such inspections, borings, tests, reports, or other information are not satisfactory to Buyer, upon written notice of same to Seller, Buyer shall be immediately refunded all sums deposited by Buyer hereunder and this Agreement shall be terminated and of no further force and effect. If no written objection is made by the Buyer within the stated period, this contingency shall be deemed to be waived by the Buyer and the parties shall proceed to closing in accordance with the terms of this Purchase Agreement and Buyer shall be deemed to have purchased the Property in an "AS IS" condition.

SELLER'S REPRESENTATIONS

Seller represents to Buyer as follows:

To the best of Seller's knowledge, there is no pending litigation affecting all or any part of the Property, or Seller's interest in it.

To the best of Seller's knowledge, there are no unrecorded interests of any person(s) or entity(ies) in and to the Property whatsoever (including, but not limited to, easements, profits, and licenses).

To the best of Seller's knowledge, there are no easements, either above the surface, at grade, or subsurface, other than utility easements of record, which would affect or interfere with Buyer's use and enjoyment of the Property, as determined by Buyer.

To the best of Seller's knowledge, there are no underground storage tanks or hazardous or toxic substances existing on, under, or above the Property as defined in any federal, state, or local law, regulation, rule, statute, or directive, nor is there any asbestos or urea formaldehyde foam insulation installed in or on the Property.

Seller will transfer all division rights available to Buyer with the Deed.

POSSESSION/RIGHT OF OCCUPANCY

Buyer may take possession of the Property sixty (60) days after the termination of the Life Estate if the Life Estate is terminated by death of the Seller. In the event the termination of the Life Estate is by vacation for more than 365 consecutive days, Buyer shall be entitled to possession of the Property immediately at termination. Upon termination, Seller and/or Seller's authorized representative must remove all personal property from the premises. The following items must

not be removed from the premises upon termination

CONDITION OF PROPERTY

Seller agrees that the Property will remain in substantially the same condition in which it existed as of the date of this Agreement for the period through the last date of Seller's ownership and possession of the Property. Seller and Buyer agree that Buyer shall be permitted to conduct a walk-through inspection of the premises and Property within 24 hours of the date of closing to enable the Buyer to confirm that the Property is in substantially the same condition as existed upon the date of Buyer's physical inspection(s). If Buyer is not then satisfied that the premises has been maintained by Seller as required, Buyer shall have the right to delay the closing until Seller returns the premises and Property to the required condition at Seller's expense. If the Seller fails or refuses to return the premises and Property to the required condition within fourteen (14) days of Buyer's demand for same, Buyer shall have the right (but not the obligation) to declare this Agreement to buy and sell the Property null and void and immediately thereafter all deposits paid by Buyer shall be returned to Buyer.

<u>BROKER</u>

Buyer and Seller affirm that no other real estate brokers other than Coldwell Banker Town & Country Real Estate ("Broker") are entitled to a commission in this transaction. At Closing, Buyer and Seller agree to pay the Broker commission equal to five (5%) percent of the Purchase Price, with each Buyer and Seller to pay two and one-half (2.5%) percent of the Purchase Price. Both parties represent that no other broker is involved in this Agreement and each party indemnifies the other against brokerage commissions or claims arising out of the indemnifying party's actions.

EXPIRATION

It is contemplated, but not required, that this Agreement will be signed by the Buyer first, with the Earnest Money Deposit given to the Title Company. In such event, Seller shall have fourteen (14) business days from the date of receipt of the Agreement after it has been executed by Buyer to accept and deliver a countersigned original of this Agreement to Buyer or Title Company; otherwise this Agreement shall constitute an expired offer to purchase and the Earnest Money Deposit shall be immediately returned to the Buyer.

TIME IS OF THE ESSENCE

At all times under this Agreement where certain time constraints are set forth, the parties have agreed that TIME IS OF THE ESSENCE and that no extensions of said time limits are expected or agreed to unless specifically agreed to in writing.

RISK OF LOSS

Seller and Buyer agree that the Michigan Uniform Vendor and Buyer Risk Act (MCLA § 565.701, et seq.) shall be applicable to this Agreement, except that Buyer shall have the sole uncontrolled discretion to determine and define what constitutes "material" damage or destruction.

DUE ON SALE

Seller understands that consummation of the sale or transfer of the Property described in this Agreement shall not relieve the Seller of any liability that Seller may have under the mortgage(s) to which the Property is subject, unless otherwise agreed to by the lender or required by law or regulation.

BUYER'S DEFAULT

In the event of material default by the Buyer under this Agreement, Seller may, as Seller's sole option, declare a forfeiture hereunder and retain the deposit as liquidated damages.

SELLER'S DEFAULT

In the event of material default by Seller under this Agreement, Buyer may, at Buyer's option, elect to enforce the terms of this Agreement, or be entitled to an immediate refund of the entire deposit in full termination of this Agreement.

CHOICE OF LAW

This Agreement shall be governed by and construed in accordance with the laws of the State of Michigan that are applicable to agreements made and to be performed in that State. Should any court action be commenced at any time involving or concerning this Agreement, the parties hereto consent and agree to jurisdiction and venue being in the State of Michigan Circuit Court in Oakland County. The agreement of the parties in this paragraph shall survive the Closing of this transaction.

LEGAL DOCUMENT; INTERPRETATION

This is a legal and binding document, and both Buyer and Seller acknowledge that they have been advised to consult an attorney to protect their interests in this transaction. Where the transaction involves financial and tax consequences, the parties acknowledge that they have been advised to seek the advice of their accountant or financial adviser. No provision in this Agreement is to be interpreted for or against any party because that party or that party's legal representative drafted the provision.

NOTICES

All notices and demands required or permitted under this Agreement shall be in writing and shall be served personally or by postage prepaid United States first class, certified (return receipt requested), or registered mail, addressed to the party at the address indicated on page 1 hereof or to such other place as may be designed by notice given in accordance with this section. It is agreed to by the parties that offers, acceptances and notices required hereunder may, but are not required to, be delivered by facsimile (fax) copy to the parties or their agents provided a hard copy (originally signed copy) is mailed or delivered in a timely manner. If faxed, the date and time of the receipt of the fax shall be the date and time of said offer, acceptance or notice. If not faxed, notice shall be deemed to have been given on the earlier of (a) the date of personal delivery, (c) the date when received, or (c) one (1) day after mailing if mailed in the State of Michigan.

GRAMMAR AND HEADINGS

Whenever words herein are used in the masculine, they shall be read in the feminine or neuter whenever they would so apply and vice versa, and words in this Agreement that are singular shall be read as plural whenever the latter would so apply and vice versa. The headings contained herein are for the convenience of the parties and are not to be used in construing the provisions of this Agreement.

BINDING EFFECT

The covenants, representations and agreements herein are binding upon and inure to the benefit of the parties hereto, their respective heirs, representatives, successors and assigns, and shall survive the Closing where indicated.

DATE OF EXECUTION

The date of execution of this Agreement shall be the date on which the last person to sign this document (in its final form) shall have signed the document. In the event the parties fail to insert the date of execution beneath their signatures below, then the date of execution shall be the date on which Seller actually signed the document. IT IS THEREFORE VERY IMPORTANT FOR EACH PERSON SIGNING THIS DOCUMENT TO PLACE THE DATE OF SIGNING IN THE SPACE PROVIDED BELOW THEIR SIGNATURE.

ENTIRE AGREEMENT/WRITTEN AGREEMENTS ONLY

This Agreement contains the entire agreement between Seller and Buyer. There are no agreements, representations, statements, or understandings which have been relied on by Seller or Buyer which are not stated in this Agreement. IT IS THE PARTIES' INTENT IN THEIR DEALINGS THAT IF IT IS NOT IN WRITING, IT IS NOT ENFORCEABLE. This Agreement (and written and signed addenda, if any) cannot be modified, altered, or otherwise amended without a writing being duly signed or initialed, as the case may be, by both Seller and Buyer. The parties agree that facsimile signatures and duly initialed changes are legally enforceable provided the applicable writing contains such signature or initials of all parties to this Agreement.

ACCORDINGLY, Seller and Buyer have executed this Purchase Agreement as of the date written below.

[SIGNATURES ON FOLLOWING PAGE]

SELLERS:

NANCY C. JAMIESON

Nancy C. Jamieson Dated: March __, 2022

THE ESTATE OF RICHARD L. JAMIESON

Nancy C. Jamieson, Authorized Representative Dated: March __, 2022

BUYER TOWNSHIP OF HIGHLAND

By: Rick Hamill Its: Supervisor Dated: March , 2022

By: Tami Flowers Its: Clerk Dated: March , 2022 Exhibit A

Legal Description

BUDGET AMENDMENT WORKSHEET 2022 PROPOSED BUDGET AMENDMENTS BOARD MEETING - April 4, 2022

FUND & ACCOUNT		ORIGINAL BUDGET 12/31/2022	AS AMENDED 12/31/2022	PROPOSED AMENDMENTS	PROPOSED NEW BUDGET
CAPITAL IMPROVEMI Revenues:	ENT FUND				
401-000-692.000 Expenditures:	APPROPRIATION FUND BAL.	\$4,187,000.00	\$4,302,000.00	+ \$205,000.00 =	\$4,507,000.00
401-261-972.000	PROPERTY PURCHASE	\$0.00	\$0.00 ·	+ \$205,000.00 =	\$205,000.00

Purpose of Amendment:

To appropriate funds for the purchase of property.



Memorandum

To:Township Board of TrusteesFrom:Tami FlowersDate:March 30, 2022Subject:Proposed Ballot Language

I expect that we will have a discussion at the board meeting to determine the board's position regarding the renewal of the Fire millage this year. In preparation for this topic, I had asked our attorney to draft some ballot proposal language for your review which you can see below. The deadline for approving ballot proposals for the August 2nd election is May 10th.

Shall the previously authorized increase in the tax limitations imposed under Article IX, Sec. 6 of the Michigan Constitution in the Charter Township of Highland, as reduced by the required millage rollback, be renewed at the reduced amount of 1.3484 mill(s) (\$ 1.3484 per \$1,000 of taxable value) and increased by the amount of .50 mill (\$0.50 per \$1,000 of taxable value) both for four (4) years, 2023 through 2026, inclusive, for the purpose of providing medical and fire services in the township, and shall the township be authorized to levy this millage on all taxable property in the township raising an estimated \$1,640,186 (based on 2021 tax rate) in the first year of the levy? The proposed millage is a renewal of a previously authorized millage and restoration of previously authorized millage lost as a result of the reduction required by the Michigan Constitution of 1963.



Warm inside. Great outdoors.

RESOLUTION 22-09 APPROVING SUBMISSION OF FIRE MILLAGE PROPOSITION TO ELECTORS

At the regular meeting of the Township Board of the Charter Township of Highland, Oakland County, Michigan, held on April 4, 2022.

PRESENT:		
ABSENT:		
	The following resolution was offered by	and seconded by

_____:

WHEREAS, the Charter Township of Highland (the "Township") is authorized to submit to the electors of the Township the question of increasing the tax limitations of the Township; and

WHEREAS, this Township Board has determined that it is appropriate to submit a millage increase proposition set forth on Exhibit A attached hereto to the electors of the Township at the primary election to be held on August 2, 2022.

NOW, THEREFORE, BE IT RESOLVED by the Township Board of the Charter Township of Highland, as follows:

1. The proposition set forth on Exhibit A shall be submitted to the electors of the Township at the primary election to be held in the Township on August 2, 2022.

2. The Township Clerk is hereby directed to do all things necessary to provide for the submission of the aforesaid proposition to the electors of the Township at the primary election to be held on August 2, 2022.

3. All resolutions and parts of resolutions, insofar as the same may be in conflict herewith, are hereby rescinded.

RESOLUTION DECLARED ADOPTED.

STATE OF MICHIGAN)) SS COUNTY OF OAKLAND)

I, the undersigned, the duly qualified and acting Clerk of the Charter Township of Highland, Oakland County, Michigan, do hereby certify that the foregoing is a true and complete copy of a resolution adopted at a regular meeting of the Township Board of said Township held on April 4, 2022, the original of which is on file in my office. Notice of said meeting was given in accordance with the open meetings act.

IN WITNESS WHEREOF, I have hereunto affixed my official signature this _____ day of April, 2022.

Township Clerk Charter Township of Highland

EXHIBIT A

TOWNSHIP FIRE DEPARTMENT MILLAGE

Shall the previously authorized increase in the tax limitations imposed under Article IX, Sec. 6 of the Michigan Constitution in the Charter Township of Highland, as reduced by the required millage rollback, be renewed at the reduced amount of 1.3484 mill(s) (\$ 1.3484 per \$1,000 of taxable value) and increased by the amount of .50 mill (\$0.50 per \$1,000 of taxable value) both for four (4) years, 2023 through 2026, inclusive, for the purpose of providing medical and fire services in the township, and shall the township be authorized to levy this millage on all taxable property in the township raising an estimated \$1,640,186 (based on 2021 tax rate) in the first year of the levy? The proposed millage is a renewal of a previously authorized millage lost as a result of the reduction required by the Michigan Constitution of 1963.

10. Adjourn

Time: _____